# TeMA

Journal of Land Use, Mobility and Environment

This special issue collects a selection of peer-review papers presented at the 8th International Conference INPUT 2014 titled "Smart City: planning for energy, transportation and sustainability of urban systems", held on 4-6 June in Naples, Italy. The issue includes recent developments on the theme of relationship between innovation and city management and planning.

Tema is the Journal of Land use, Mobility and Environment and offers papers with a unified approach to planning and mobility. TeMA Journal has also received the Sparc Europe Seal of Open Access Journals released by Scholarly Publishing and Academic Resources Coalition (SPARC Europe) and the Directory of Open Access Journals (DOAJ).



and sustainability of the urban system



# **SMART CITY**

# PLANNING FOR ENERGY, TRANSPORTATION AND SUSTAINABILITY OF THE URBAN SYSTEM Special Issue, June 2014

# Published by

Laboratory of Land Use Mobility and Environment
DICEA - Department of Civil, Architectural and Environmental Engineering
University of Naples "Federico II"

TeMA is realised by CAB - Center for Libraries at "Federico II" University of Naples using Open Journal System

Editor-in-chief: Rocco Papa print ISSN 1970-9889 | on line ISSN 1970-9870

Lycence: Cancelleria del Tribunale di Napoli, n° 6 of 29/01/2008

# **Editorial correspondence**

Laboratory of Land Use Mobility and Environment
DICEA - Department of Civil, Architectural and Environmental Engineering
University of Naples "Federico II"
Piazzale Tecchio, 80
80125 Naples

web: www.tema.unina.it

e-mail: redazione.tema@unina.it



TeMA. Journal of Land Use, Mobility and Environment offers researches, applications and contributions with a unified approach to planning and mobility and publishes original inter-disciplinary papers on the interaction of transport, land use and environment. Domains include engineering, planning, modeling, behavior, economics, geography, regional science, sociology, architecture and design, network science, and complex systems.

The Italian National Agency for the Evaluation of Universities and Research Institutes (ANVUR) classified TeMA as scientific journals in the Areas 08. TeMA has also received the Sparc Europe Seal for Open Access Journals released by Scholarly Publishing and Academic Resources Coalition (SPARC Europe) and the Directory of Open Access Journals (DOAJ). TeMA is published under a Creative Commons Attribution 3.0 License and is blind peer reviewed at least by two referees selected among high-profile scientists by their competences. TeMA has been published since 2007 and is indexed in the main bibliographical databases and it is present in the catalogues of hundreds of academic and research libraries worldwide.

### **EDITOR-IN-CHIEF**

Rocco Papa, Università degli Studi di Napoli Federico II, Italy

### EDITORIAL ADVISORY BOARD

Luca Bertolini, Universiteit van Amsterdam, Netherlands Virgilio Bettini, Università luav di Venezia, Italy Dino Borri, Politecnico di Bari, Italy Enrique Calderon, Universidad Politécnica de Madrid, Spain Roberto Camagni, Politecnico di Milano, Italy Robert Leonardi, London School of Economics and Political Science, United Kingdom Raffaella Nanetti, College of Urban Planning and Public Affairs, United States Agostino Nuzzolo, Università degli Studi di Roma Tor Vergata, Italy Rocco Papa, Università degli Studi di Napoli Federico II, Italy

# **EDITORS**

Agostino Nuzzolo, Università degli Studi di Roma Tor Vergata, Italy Enrique Calderon, Universidad Politécnica de Madrid, Spain Luca Bertolini, Universiteit van Amsterdam, Netherlands Romano Fistola, Dept. of Engineering - University of Sannio - Italy, Italy Adriana Galderisi, Università degli Studi di Napoli Federico II, Italy Carmela Gargiulo, Università degli Studi di Napoli Federico II, Italy Giuseppe Mazzeo, CNR - Istituto per gli Studi sulle Società del Mediterraneo, Italy

# **EDITORIAL SECRETARY**

Rosaria Battarra, CNR - Istituto per gli Studi sulle Società del Mediterraneo, Italy Andrea Ceudech, TeMALab, Università degli Studi di Napoli Federico II, Italy Rosa Anna La Rocca, TeMALab, Università degli Studi di Napoli Federico II, Italy Enrica Papa, University of Amsterdam, Netherlands

# Journal of Land Use, Mobility and Environment

This special issue of TeMA collects the papers presented at the 8th International Conference INPUT 2014 which will take place in Naples from 4th to 6th June. The Conference focuses on one of the central topics within the urban studies debate and combines, in a new perspective, researches concerning the relationship between innovation and management of city changing.



# **CONFERENCE COMMITTEE**

Dino Borri, Polytechnic University of Bari, Italy
Arnaldo Cecchini, University of Sassari, Italy
Romano Fistola, University of Sannio, Italy
Lilli Gargiulo, University of Naples Federico II, Italy
Giuseppe B. Las Casas, University of Basilicata, Italy
Agostino Nuzzolo, University of Rome, Italy
Rocco Papa, University of Naples Federico II, Italy
Giovanni Rabino, Polytechnic University of Milan, Italy
Maurizio Tira, University of Brescia, Italy
Corrado Zoppi, University of Cagliari, Italy

# **SCIENTIFIC COMMITTEE**

Emanuela Abis, University of Cagliari, Italy
Nicola Bellini, Institute of Management, Scuola Superiore Sant'Anna Pisa, Italy
Mariolina Besio Dominici, University of Genoa, Italy
Ivan Blecic, University of Sassari, Italy
Dino Borri, Polytechnic University of Bari, Italy
Grazia Brunetta, Polytechnic University of Turin, Italy
Roberto Busi, University of Brescia, Italy
Domenico Camarda, Polytechnic University of Bari, Italy
Michele Campagna, University of Cagliari, Italy
Arnaldo Cecchini, University of Sassari, Italy
Donatella Cialdea, University of Molise, Italy

Valerio Cutini, University of Pisa, Italy, Italy Luciano De Bonis, University of Molise, Italy Andrea De Montis, University of Sassari, Italy

Filippo de Rossi, University of Sannio (Dean of the University of Sannio), Italy

Lidia Diappi, Polytechnic University of Milan, Italy

Isidoro Fasolino, University of Salerno, Italy

Mariano Gallo, University of Sannio, Italy

Lilli Gargiulo, University of Naples Federico II, Italy

Roberto Gerundo, University of Salerno, Italy

Paolo La Greca, University of Catania, Italy

Giuseppe B. Las Casas, University of Basilicata, Italy

Robert Laurini, University of Lyon, France

Antonio Leone, Tuscia University, Italy

Anna Loffredo, Institute of Management, Scuola Superiore Sant'Anna Pisa, Italy

Silvana Lombardo, University of Pisa, Italy

Giovanni Maciocco, University of Sassari, Italy

Giulio Maternini, University of Brescia, Italy



Francesco Domenico Moccia, University of Naples Federico II, Italy Bruno Montella, University of Naples "Federico II" (Director of DICEA), Italy Beniamino Murgante, University of Basilicata, Italy Agostino Nuzzolo, University of Rome, Italy Sylvie Occelli, IRES Turin, Italy Rocco Papa, University of Naples Federico II, Italy Maria Paradiso, University of Sannio, Italy Domenico Patassini, IUAV, Venice, Italy Michele Pezzagno, University of Brescia, Italy Fulvia Pinto, Polytechnic University of Milan, Italy Giovanni Rabino, Polytechnic University of Milan, Italy Giuseppe Roccasalva, Polytechnic University of Turin, Italy Bernardino Romano, University of L'Aquila, Italy Francesco Russo, Mediterranean University Reggio Calabria, Italy Michelangelo Russo, University of Naples Federico II, Italy Ferdinando Semboloni, University of Firenze, Italy Agata Spaziante, Polytechnic University of Turin, Italy Michela Tiboni, University of Brescia, Italy Maurizio Tira, University of Brescia, Italy Simona Tondelli, University of Bologna, Italy Umberto Villano, University of Sannio (Director of DING), Italy Ignazio Vinci, University of Palermo, Italy Corrado Zoppi, University of Cagliari, Italy

# LOCAL SCIENTIFIC COMMITTEE

Rosaria Battarra, ISSM, National Research Council, Italy Romano Fistola, DING, University of Sannio, Italy Lilli Gargiulo, DICEA, University of Naples Federico II, Italy Adriana Galderisi, DICEA, University of Naples Federico II, Italy Rosa Anna La Rocca, DICEA, University of Naples Federico II, Italy Giuseppe Mazzeo, ISSM, National Research Council, Italy Enrica Papa, University of Amsterdam, Netherlands

# LOCAL ADMINISTRATIVE TEAM

Gennaro Angiello, TeMA Lab, University of Naples Federico II, Italy Gerardo Carpentieri, TeMA Lab, University of Naples Federico II, Italy Stefano Franco, TeMA Lab, University of Naples Federico II, Italy Laura Russo, TeMA Lab, University of Naples Federico II, Italy Floriana Zucaro, TeMA Lab, University of Naples Federico II, Italy



# **EIGHTH INTERNATIONAL CONFERENCE INPUT 2014**

# SMART CITY. PLANNING FOR ENERGY, TRANSPORTATION AND SUSTAINABILITY OF THE URBAN SYSTEM

This special issue of TeMA collects the papers presented at the Eighth International Conference INPUT, 2014, titled "Smart City. Planning for energy, transportation and sustainability of the urban system" that takes place in Naples from 4 to 6 of June 2014.

INPUT (Innovation in Urban Planning and Territorial) consists of an informal group/network of academic researchers Italians and foreigners working in several areas related to urban and territorial planning. Starting from the first conference, held in Venice in 1999, INPUT has represented an opportunity to reflect on the use of Information and Communication Technologies (ICTs) as key planning support tools. The theme of the eighth conference focuses on one of the most topical debate of urban studies that combines , in a new perspective, researches concerning the relationship between innovation (technological, methodological, of process etc..) and the management of the changes of the city. The Smart City is also currently the most investigated subject by TeMA that with this number is intended to provide a broad overview of the research activities currently in place in Italy and a number of European countries. Naples, with its tradition of studies in this particular research field, represents the best place to review progress on what is being done and try to identify some structural elements of a planning approach.

Furthermore the conference has represented the ideal space of mind comparison and ideas exchanging about a number of topics like: planning support systems, models to geo-design, qualitative cognitive models and formal ontologies, smart mobility and urban transport, Visualization and spatial perception in urban planning innovative processes for urban regeneration, smart city and smart citizen, the Smart Energy Master project, urban entropy and evaluation in urban planning, etc..

The conference INPUT Naples 2014 were sent 84 papers, through a computerized procedure using the website www.input2014.it . The papers were subjected to a series of monitoring and control operations. The first fundamental phase saw the submission of the papers to reviewers. To enable a blind procedure the papers have been checked in advance, in order to eliminate any reference to the authors. The review was carried out on a form set up by the local scientific committee. The review forms received were sent to the authors who have adapted the papers, in a more or less extensive way, on the base of the received comments. At this point (third stage), the new version of the paper was subjected to control for to standardize the content to the layout required for the publication within TeMA. In parallel, the Local Scientific Committee, along with the Editorial Board of the magazine, has provided to the technical operation on the site TeMA (insertion of data for the indexing and insertion of pdf version of the papers). In the light of the time's shortness and of the high number of contributions the Local Scientific Committee decided to publish the papers by applying some simplifies compared with the normal procedures used by TeMA. Specifically:

- Each paper was equipped with cover, TeMA Editorial Advisory Board, INPUT Scientific Committee, introductory page of INPUT 2014 and summary;
- Summary and sorting of the papers are in alphabetical order, based on the surname of the first author;
- Each paper is indexed with own DOI codex which can be found in the electronic version on TeMA website (www.tema.unina.it). The codex is not present on the pdf version of the papers.



# SMART CITY PLANNING FOR ENERGY, TRANSPORTATION AND SUSTAINABILITY OF THE URBAN SYSTEM Special Issue, June 2014

# Contents

1.	The Plan in Addressing the Post Shock Conflicts 2009-2014.  A First Balance Sheet of the Reconstruction of L'Aquila Fabio Andreassi, Pierluigi Properzi	1-13
2.	Assessment on the Expansion of Basic Sanitation Infrastructure. In the Metropolitan Area of Belo Horizonte - 2000/2010 Grazielle Anjos Carvalho	15-26
3.	Temporary Dwelling of Social Housing in Turin.  New Responses to Housing Discomfort  Giulia Baù, Luisa Ingaramo	27-37
4.	Smart Communities. Social Innovation at the Service of the Smart Cities Massimiliano Bencardino, Ilaria Greco	39-51
5.	Online Citizen Reporting on Urban Maintenance: A Collection, Evaluation and Decision Support System Ivan Blečić, Dario Canu, Arnaldo Cecchini, Giuseppe Andrea Trunfio	53-63
6.	Walkability Explorer. An Evaluation and Design Support Tool for Walkability Ivan Blečić, Arnaldo Cecchini, Tanja Congiu, Giovanna Fancello, Giuseppe Andrea Trunfio	65-76
7.	Diachronic Analysis of Parking Usage: The Case Study of Brescia Riccardo Bonotti, Silvia Rossetti, Michela Tiboni, Maurizio Tira	77-85
8.	Crowdsourcing. A Citizen Participation Challenge Júnia Borges, Camila Zyngier	87-96
9.	Spatial Perception and Cognition Review.  Considering Geotechnologies as Urban Planning Strategy  Júnia Borges, Camila Zyngier, Karen Lourenço, Jonatha Santos	97-108

10.	Dilemmas in the Analysis of Technological Change. A Cognitive Approach to Understand Innovation and Change in the Water Sector  Dino Borri, Laura Grassini	109-127
11.	Learning and Sharing Technology in Informal Contexts.  A Multiagent-Based Ontological Approach  Dino Borri, Domenico Camarda, Laura Grassini, Mauro Patano	129-140
12.	Smartness and Italian Cities. A Cluster Analysis Flavio Boscacci, Ila Maltese, Ilaria Mariotti	141-152
13.	Beyond Defining the Smart City.  Meeting Top-Down and Bottom-Up Approaches in the Middle  Jonas Breuer, Nils Walravens, Pieter Ballon	153-164
14.	Resilience Through Ecological Network Grazia Brunetta, Angioletta Voghera	165-173
15.	ITS System to Manage Parking Supply: Considerations on Application to the "Ring" in the City of Brescia Susanna Bulferetti, Francesca Ferrari, Stefano Riccardi	175-186
16.	Formal Ontologies and Uncertainty. In Geographical Knowledge Matteo Caglioni, Giovanni Fusco	187-198
17.	Geodesign From Theory to Practice: In the Search for Geodesign Principles in Italian Planning Regulations Michele Campagna, Elisabetta Anna Di Cesare	199-210
18.	Geodesign from Theory to Practice: From Metaplanning to 2nd Generation of Planning Support Systems Michele Campagna	211-221
19.	The Energy Networks Landscape. Impacts on Rural Land in the Molise Region Donatella Cialdea, Alessandra Maccarone	223-234
20.	Marginality Phenomena and New Uses on the Agricultural Land.  Diachronic and Spatial Analyses of the Molise Coastal Area  Donatella Cialdea, Luigi Mastronardi	235-245
21.	Spatial Analysis of Urban Squares. 'Siccome Umbellico al corpo dell'uomo' Valerio Cutini	247-258

22.	Co-Creative, Re-Generative Smart Cities. Smart Cities and Planning in a Living Lab Perspective 2 Luciano De Bonis, Grazia Concilio, Eugenio Leanza, Jesse Marsh, Ferdinando Trapani	259-270
23.	The Model of Voronoi's Polygons and Density: Diagnosis of Spatial Distribution of Education Services of EJA in Divinópolis, Minas Gerais, Brazil Diogo De Castro Guadalupe, Ana Clara Mourão Moura	271-283
24.	Rural Architectural Intensification: A Multidisciplinar Planning Tool Roberto De Lotto, Tiziano Cattaneo, Cecilia Morelli Di Popolo, Sara Morettini, Susanna Sturla, Elisabetta Venco	285-295
25.	Landscape Planning and Ecological Networks.  Part A. A Rural System in Nuoro, Sardinia  Andrea De Montis, Maria Antonietta Bardi, Amedeo Ganciu, Antonio Ledda, Simone Caschili, Maurizio Mulas, Leonarda Dessena, Giuseppe Modica, Luigi Laudari, Carmelo Riccardo Fichera	297-307
26.	Landscape Planning and Ecological Networks.  Part B. A Rural System in Nuoro, Sardinia  Andrea De Montis, Maria Antonietta Bardi, Amedeo Ganciu, Antonio Ledda, Simone Caschili, Maurizio Mulas, Leonarda Dessena, Giuseppe Modica, Luigi Laudari, Carmelo Riccardo Fichera	309-320
27.	Sea Guidelines. A Comparative Analysis: First Outcomes Andrea De Montis, Antonio Ledda, Simone Caschili, Amedeo Ganciu, Mario Barra, Gianluca Cocco, Agnese Marcus	321-330
28.	Energy And Environment in Urban Regeneration.  Studies for a Method of Analysis of Urban Periphery Paolo De Pascali, Valentina Alberti, Daniela De Ioris, Michele Reginaldi	331-339
29.	Achieving Smart Energy Planning Objectives. The Approach of the Transform Project llaria Delponte	341-351
30.	From a Smart City to a Smart Up-Country. The New City-Territory of L'Aquila Donato Di Ludovico, Pierluigi Properzi, Fabio Graziosi	353-364
31.	Geovisualization Tool on Urban Quality. Interactive Tool for Urban Planning Enrico Eynard, Marco Santangelo, Matteo Tabasso	365-375

32.	Visual Impact in the Urban Environment. The Case of Out-of-Scale Buildings Enrico Fabrizio, Gabriele Garnero	377-388
33.	Smart Dialogue for Smart Citizens: Assertive Approaches for Strategic Planning Isidoro Fasolino, Maria Veronica Izzo	389-401
34.	Digital Social Networks and Urban Spaces Pablo Vieira Florentino, Maria Célia Furtado Rocha, Gilberto Corso Pereira	403-415
35.	Social Media Geographic Information in Tourism Planning Roberta Floris, Michele Campagna	417-430
36.	Re-Use/Re-Cycle Territories: A Retroactive Conceptualisation for East Naples Enrico Formato, Michelangelo Russo	431-440
37.	<b>Urban Land Uses and Smart Mobility</b> Mauro Francini, Annunziata Palermo, Maria Francesca Viapiana	441-452
38.	The Design of Signalised Intersections at Area Level.  Models and Methods  Mariano Gallo, Giuseppina De Luca, Luca D'acierno	453-464
39.	Piano dei Servizi. Proposal for Contents and Guidelines Roberto Gerundo, Gabriella Graziuso	465-476
40.	Social Housing in Urban Regeneration. Regeneration Heritage Existing Building: Methods and Strategies Maria Antonia Giannino, Ferdinando Orabona	477-486
41.	Using GIS to Record and Analyse Historical Urban Areas Maria Giannopoulou, Athanasios P. Vavatsikos, Konstantinos Lykostratis, Anastasia Roukouni	487-497
42.	Network Screening for Smarter Road Sites: A Regional Case Attila Grieco, Chiara Montaldo, Sylvie Occelli, Silvia Tarditi	499-509
43.	Li-Fi for a Digital Urban Infrastructure: A Novel Technology for the Smart City Corrado lannucci, Fabrizio Pini	511-522
44.	Open Spaces and Urban Ecosystem Services. Cooling Effect towards Urban Planning in South American Cities Luis Inostroza	523-534



<b>45. From RLP to SLP: Two Different Approaches to Landscape Planning</b> Federica Isola, Cheti Pira	535-543
46. Revitalization and its Impact on Public.  Space Organization A Case Study of Manchester in UK,  Lyon in France and Łódź in Poland  Jarosław Kazimierczak	545-556
47. Geodesign for Urban Ecosystem Services Daniele La Rosa	557-565
48. An Ontology of Implementation Plans of Historic Centers: A Case Study Concerning Sardinia, Italy Sabrina Lai, Corrado Zoppi	567-579
49. Open Data for Territorial Specialization Assessment.  Territorial Specialization in Attracting Local Development Funds: an Assessment. Procedure Based on Open Data and Open Tools Giuseppe Las Casas, Silvana Lombardo, Beniamino Murgante, Piergiuseppe Pontrandolfi, Francesco Scorza	581-595
50. Sustainability And Planning. Thinking and Acting According to Thermodinamics Laws Antonio Leone, Federica Gobattoni, Raffaele Pelorosso	597-606
51. Strategic Planning of Municipal Historic Centers. A Case Study Concerning Sardinia, Italy Federica Leone, Corrado Zoppi	607-619
52. A GIS Approach to Supporting Nightlife Impact Management: The Case of Milan Giorgio Limonta	621-632
53. Dealing with Resilience Conceptualisation. Formal Ontologies as a Tofor Implementation of Intelligent Geographic Information Systems Giampiero Lombardini	ool 633-644
54. Social Media Geographic Information: Recent Findings and Opportunities for Smart Spatial Planning Pierangelo Massa, Michele Campagna	645-658
55. Zero Emission Mobility Systems in Cities. Inductive Recharge System Planning in Urban Areas Giulio Maternini, Stefano Riccardi, Margherita Cadei	659-669

56.	Urban Labelling: Resilience and Vulnerability as Key Concepts for a Sustainable Planning Giuseppe Mazzeo	671-682
57.	Defining Smart City. A Conceptual Framework Based on Keyword Analysis Farnaz Mosannenzadeh, Daniele Vettorato	683-694
58.	Parametric Modeling of Urban Landscape: Decoding the Brasilia of Lucio Costa from Modernism to Present Days Ana Clara Moura, Suellen Ribeiro, Isadora Correa, Bruno Braga	695-708
59.	Smart Mediterranean Logics. Old-New Dimensions and Transformations of Territories and Cites-Ports in Mediterranean Emanuela Nan	709-718
60.	Mapping Smart Regions. An Exploratory Approach Sylvie Occelli, Alessandro Sciullo	719-728
61.	Planning Un-Sustainable Development of Mezzogiorno.  Methods and Strategies for Planning Human Sustainable Development Ferdinando Orabona, Maria Antonia Giannino	729-736
62.	The Factors Influencing Transport Energy Consumption in Urban Areas: a Review Rocco Papa, Carmela Gargiulo, Gennaro Angiello	737-747
63.	Integrated Urban System and Energy Consumption Model: Residential Buildings Rocco Papa, Carmela Gargiulo, Gerardo Carpentieri	749-758
64.	Integrated Urban System and Energy Consumption Model: Public and Singular Buildings Rocco Papa, Carmela Gargiulo, Mario Cristiano	759-770
65.	Urban Smartness Vs Urban Competitiveness: A Comparison of Italian Cities Rankings Rocco Papa, Carmela Gargiulo, Stefano Franco, Laura Russo	771-782
66.	Urban Systems and Energy Consumptions: A Critical Approach Rocco Papa, Carmela Gargiulo, Floriana Zucaro	783-792
67.	Climate Change and Energy Sustainability. Which Innovations in European Strategies and Plans Rocco Papa, Carmela Gargiulo, Floriana Zucaro	793-804



68.	Bio-Energy Connectivity And Ecosystem Services.  An Assessment by Pandora 3.0 Model for Land Use Decision Making Raffaele Pelorosso, Federica Gobattoni, Francesco Geri, Roberto Monaco, Antonio Leone	805-816
69.	Entropy and the City. GHG Emissions Inventory: a Common Baseline for the Design of Urban and Industrial Ecologies Michele Pezzagno, Marco Rosini	817-828
70.	<b>Urban Planning and Climate Change: Adaptation and Mitigation Strategies</b> Fulvia Pinto	829-840
71.	Urban Gaming Simulation for Enhancing Disaster Resilience. A Social Learning Tool for Modern Disaster Risk Management Sarunwit Promsaka Na Sakonnakron, Pongpisit Huyakorn, Paola Rizzi	841-851
72.	Visualisation as a Model. Overview on Communication Techniques in Transport and Urban Planning Giovanni Rabino, Elena Masala	853-862
73.	Ontologies and Methods of Qualitative Research in Urban Planning Giovanni Rabino	863-869
74.	City/Sea Searching for a New Connection. Regeneration Proposal for Naples Waterfront Like an Harbourscape: Comparing Three Case Studies Michelangelo Russo, Enrico Formato	871-882
75.	Sensitivity Assessment. Localization of Road Transport Infrastructures in the Province of Lucca Luisa Santini, Serena Pecori	883-895
76.	Creating Smart Urban Landscapes.  A Multimedia Platform for Placemaking  Marichela Sepe	897-907
77.	Virtual Power Plant. Environmental Technology Management Tools of The Settlement Processes  Maurizio Sibilla	909-920
78.	Ecosystem Services and Border Regions.  Case Study from Czech – Polish Borderland  Marcin Spyra	921-932
79.	The Creative Side of the Reflective Planner. Updating the Schön's Findings Maria Rosaria Stufano Melone, Giovanni Rabino	933-940



80.	Achieving People Friendly Accessibility.  Key Concepts and a Case Study Overview  Michela Tiboni, Silvia Rossetti	941-951
81.	Planning Pharmacies: An Operational Method to Find the Best Location Simona Tondelli, Stefano Fatone	953-963
82.	Transportation Infrastructure Impacts Evaluation: The Case of Egnatia Motorway in Greece Athanasios P. Vavatsikos, Maria Giannopoulou	965-975
83.	Designing Mobility in a City in Transition. Challenges from the Case of Palermo Ignazio Vinci, Salvatore Di Dio	977-988
84.	Considerations on the Use of Visual Tools in Planning Processes: A Brazilian Experience Camila Zyngier, Stefano Pensa, Elena Masala	989-998



Journal of Land Use, Mobility and Environment

TeMA INPUT 2014 Print ISSN 1970-9889, e- ISSN 1970-9870


DOI available on the online version

Licensed under the Creative Commons Attribution Non Commercial License 3.0 www.tema.unina.it

# SPECIAL ISSUE

Eighth International Conference INPUT Smart City - Planning for Energy, Transportation and Sustainability of the Urban System

Naples, 4-6 June 2014



# ENERGY AND ENVIRONMENT IN URBAN REGENERATION

STUDIES FOR A METHOD OF ANALYSIS OF URBAN PERIPHERY

PAOLO DE PASCALI $^a$ , VALENTINA ALBERTI $^b$ , DANIELA DE IORIS $^c$ , MICHELE REGINALDI $^d$ 

a,b,c,d Sapienza – University of Rome, PDTA Department of Planning, Design, Technology of Architecture

a e-mail: paolo.depascali@uniroma1.itx
be-mail: valentina.alberti@uniroma1.it
c e-mail: daniela@deioris@com
d e-mail: michele.reginaldi@gmail.com

## ABSTRACT

Despite planning of urban regeneration has been theorized from several decades, today activating concrete programs encounters major difficulties. Moreover, the structural nature of economic crisis and the operators tendency to maintaining obsolete models of urban transformation certainly do not help to overcome the stalemate.

The article argues, however, that this framework appears to evolve under the influence of some external factors that bring to the fore the importance of the energy - environmental components in the renewal of the existing city.

This address, focused on the concept of urban environment, seems to identify new principles of economic environmental sustainability of the city that converge towards social models of smart community and urban models of smart city.

The article then describes the research in progress regarding an operative method to define explicit and replicable bases of the urban environment concept to be considered in plans of urban renewal. Main fields of observation and measurement are "urban comfort" and "anthropogenic load (pollution)". An experimental application of the analysis is developed on the eastern area of Rome. Finally, the paper offers specific lines for the research development.

# **KEYWORDS**

Urban rehabilitation and renewal, Mapping urban environment, Urban Heat Island, Urban comfort

# 1 INTRODUCTION

Since the mid-80s of the last century, if not earlier (Campos Venuti 1987), planning regulations' focus has been on urban regeneration. In plan contents, settings for widespread programmes improving existing settlements quality, especially in the chaotic urban and metropolitan areas, have found an increasing role. Recently, there have been two converging variations on this theme: the stop of the land's use for new constructions and the redevelopment of brown field sites. In real processes, however, there have been no positive signals on both fronts. Despite the prevailing economic crisis, land use is still growing, so that at the institutional level the ISPRA Institute (i.e. *Istituto Superiore per la Protezione e la Ricerca Ambientale*)<sup>1</sup> has raised the alarm. Even with only a superficial observation, there has also been a strongly unbalanced relationship between the increasing number and size of brown field sites (especially in the suburbs) and the smallness of the upgraded or reuse areas.

The same AUDIS association (i.e. *Associazione Aree Urbane Dismesse*), despite the growing opportunities associated to urban heritage, detects a large difficulty for launching regenerative and wide-ranging programmes, so that exclusively considers and promotes them in a future perspective and with respect to a radical change in approach and application models than in the past<sup>2</sup>.

The structural nature of the crisis is in fact recognized by many observers, as well as the obsolescence of traditional of traditional urban transformation models, simply based on the push real estate. Nevertheless, the express opening of new directions and standards for the qualification of existing settlements encounters obstacles and inertia, especially in cultural terms and on the part of the operators.

This frame seems relatively fast-moving.

Some factors, outside the established relations system "government-private actors", are beginning to press a change and to overcome the stagnation in the economy of the city. The push to urban transformation begins to take on the energy and environmental value in the qualification of the existing city, more and more in terms of cultural, ideological, programme and urban policies.

These pressures come from:

- progressive enhancement of citizens sensitivity to the energy and environmental issues; the focus is on preservation of natural resources but also on protection of inhabitants health, that is under threat from the effects of unhealthy patterns of settlement; it is widely recognized as the settlements organization (or disorganization) affects the physical health of citizens in terms of pollution, hostile microclimate conditions (European Environment Agency, 2012)3 and induction of unhealthy behaviour patterns<sup>4</sup>;
- radical addresses from the EU environmental policies (for example: The 2020 Climate and Energy Package<sup>5</sup>; Commissione Europea 2011; ECORYS SCS Group 2011), programmes and operational initiatives (for example Covenant of Mayors<sup>6</sup>), increasingly directed to local authorities, communities, users, stakeholders, thus overcoming the actions of Nation States and promoting networks at the European level;
- the emergence (just at the beginning) of a new urban economy, no longer based on real estate and construction, but made up of a wide range of sectors related to the so-called knowledge economy and

\_

http://www.isprambiente.gov.it/it/events/il-consumo-di-suolo-in-italia.

http://www.audis.it/index.html?pg=12&sub=38&id=13&y=2013.

<sup>&</sup>lt;sup>3</sup> See in particular Box 2.3 Recent major heatwaves in Europe (p 18).

See chapter on "Urbanizzazione ed obesità" in Brown LR, 2002.

http://ec.europa.eu/clima/policies/package/.

<sup>&</sup>lt;sup>6</sup> http://www.covenantofmayors.eu/index\_en.html.

the green economy; but especially to finding of an economic structure whose actors are different from the traditional ones (builders, property developers and something like that), because are more sensitive to innovation, environmental protection, cultural-scientific processes and changes that are proposed for urban areas (new sectors such as ICT, Renewable Energy Sources, bio-agri-food, advanced logistics, new materials, advanced services, etc.; and new actors of the social economy such as new forms of cooperatives, groups of crowd funding, formal and informal associations of citizens, etc.).

The future outlook seems to address urban regeneration towards new economic and environmental standards of city's sustainability, aimed to cultural growth of population and their inclusion in transformative processes, as well as to defined models smart community. To these, dialectically correspond smart city's settlement patterns (European Parliament 2014), where the energy and environmental component, shared and owned by the settled community, is one of the main development drivers of the model itself. Developing such address, it is important to study and decoding the urban environment concept, as defined by the EU (Commissione delle Comunità Europee 2005), as a result of the settlements impact in terms of damage to the finite natural resources and their effects on ecosystems and on the quality of life, as well as the scope of the community attention. So it is necessary an in-depth study on the impacts that spatial configuration and functional organization of settlements exercise on urban environment.

# 2 APPLICATION OF RESEARCH TO THE EASTERN QUADRANT OF ROME

To provide a contribution and an improvement to the above study, paper's authors have been experiencing, after a long time, a research on energy and environmental characterization, applied to the vast suburban area to the east of Rome. This research has been experimenting with an analysis and intervention method that combines traditional urban systems analysis with other specific issues, arising from systemic reading of the territory and use of energy, integrated, ecological and environmental parameters with urban ones. In order to build a course of action for urban regeneration, aimed at improving urban environment quality, the environmental value rises additional terms rather than replace the traditional content of the plan. However, it assumes a structural nature, as tends to disturb and to permeate the other parameters that converge in the project.

The choice of an area in the Roman suburbs was driven by the belief that these urban and metropolitan areas currently produce the greatest impacts on the urban environment and they can be a collection of positive outcomes for living communities and for the entire urban area. In particular, the area, deeply populated and overlap of different practices (formal and informal) of urbanization after World War II, is located in the eastern part of Rome (the current IV and V Municipality), and is assumed as more representative sample in terms of specificity (local, natural, agro-forestry, historical and identity resources, etc) as well as critical aspects of the city (high building density and population, pollution from vehicular, settlement and industrial load), and more generally, to the contemporary one.

The goal of the survey methodology is to direct the urban regeneration processes (and the instrumentation of planning) towards the quality (ecological and environmental performance) of the urban environment's improvement. The human activities and, in particular, the urban pollutants factors (transport, heating of buildings, manufacturing activities) – or in other words the same physical and functional organization of the settlements – in fact, alter the physical, chemical, biological and morphological features of the natural environment; lead to dramatic consequences on the natural environment and human health in the first place, and not least on ecosystems and the cultural and historical heritage.

# 3 THE ENERGY AND ECOLOGICAL CHARACTERIZATIONS OF THE CITY: ELEMENTS FOR THE CONSTRUCTION OF A METHODOLOGICAL FRAMEWORK

The main research goal refers to articulate components in order to define the urban environment's concept in urban regeneration, through explicit and replicable basis.

At this early stage of investigation, we have been considering some factors that characterize urban environment, although they positioned between the main nodes of the contemporary city, are still not scientifically declined in the urban planning:

- residential load, in terms of pollution;
- fossil fuels' energy uses and traditional inefficient systems;
- microclimatic comfort of urban space.

These factors are obviously interrelated in cause-effect relationships and their separate treatment is instrumental, useful mainly in analytical terms, and suitable for the reconstruction phase of the project. This is true in terms of their relationship with physical and functional organization of the urban system, in order to address the plan/process toward combined strategies of adaptation and mitigation, according to the approach used by the European Environment Agency. The ultimate aim is urban sustainability's pursuit, according to the conceptual relativism of the transition (Efficiency in Transition). Defining these factors' features permits a qualitative and quantitative measurement of the observed phenomena through indicators and the resulting graphical representation with the help of indirect variables, because of specific environmental and disaggregated data's lack. The developed experimentation refers to a process plan as a cross between the top-down path (for example the General Plan, i.e. PRG, or the metropolitan one) and the bottom-up one, resulting from participatory procedures and therefore physiologically generated in limited areas. We believe that at the meeting of these two pathways (descending and ascending) it is possible effectively to intercept the above-mentioned environmental factors, as well as the total binder of the content and parts of the master plan. The environment characterizations, as previously established, are particularly evident in the compact urban periphery, as the East Area of Rome, where it is set the experimentation and where it is proposed a hypothesis of comparison and integration of these issues with the addresses of the new General Plan (PRG). The methodological route adopted in the first phase of experimental application follows two main directions of investigation, related to:

- assessment of urban comfort;
- anthropogenic load's determination, in terms of pollution.

In order to evaluate urban comfort, are taken into consideration:

- permeability of the soil, i.e. evapotranspiration's capacity in urban areas, responsible for temperature's mitigation processes. It is evaluated surface coverage of the individual blocks, in order to have the mainly artificial areas and also more permeable ones;
- quantity and quality of the green areas, a parameter closely linked to the previous size and also responsible for the mitigation's processes, as well as the improving of the open spaces' liveability; the analysis focuses on the natural heritage that is examined as the maintenance degree and the green areas' usability;
- albedo, as reflected fraction of solar radiation, linked to the colour and nature of the surface materials
  and the settlement's parts;
- urban heat island or rise in urban temperature compared to rural surroundings, because the physical and functional features of the settlement is considered the evidence test of urban metabolism. It represents the result of the above mentioned factors plus other effects (such as thermal trap,

anthropogenic heat, pollution, particulate matter, etc.) and is useful in locating the main urban conditions of discomfort in our latitudes in terms of microclimate; its evaluation is done by parametric simulations (fig. 1).

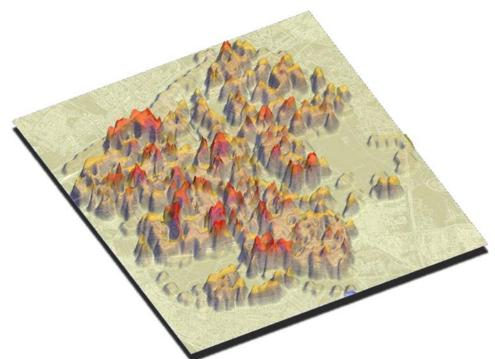


Fig. 1 Representation of heat island for the Eastern quadrant of Rome

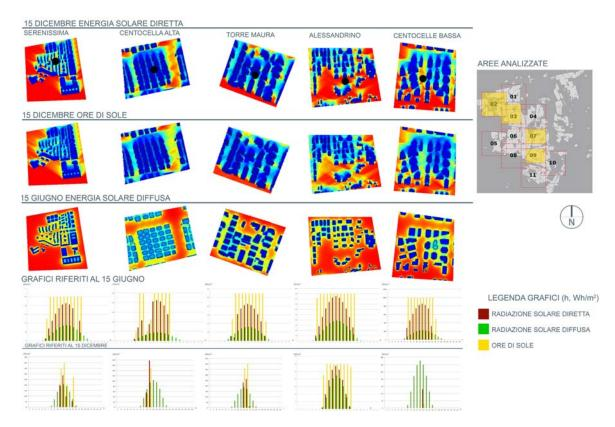


Fig. 2 The urban comfort represented by Townscope 3.2

Deeper analyzes on urban comfort are carried out on a smaller scale using specific simulation software and then different part are reassembled. The software is able to connect urban form to urban microclimate conditions through some specific factors (sky view, solar accessibility, orientation and wind protection) (Fig. 2). These assessments can be carried out ex ante and ex post, to validate the plan indications. To assess anthropogenic load that persists in the chosen urban sector, we evaluated the main components responsible for energy consumption and corresponding emissions in the three major functional areas: residential, vehicular and industrial load. The outlined analysis certainly simplifies the various interrelationships between different urban contexts (an impact does not end just inside the block and / or in close proximity to roads), as well as the various sectors involved (the interaction between the various loads, in fact, it is often more important than the sum of individual ones).

For the residential load is used an indirect indicator, such as the population density, that proceeds up to the block's level for more dense areas and census section's terms (census section) for more sparse ones. The density calculated in this way identifies "full" residential areas, in terms of crowding index, but especially of energy demand - with a certain degree of approximation, acceptable to large scale and certainly more detailed than other studies carried out by specialized institutions (for example by ENEA, De Pascali, *et al.* 2012, 97) and then in the most general sense of pollution. For the vehicular load, we have analyzed the values from a flow diagram (*Flussogramma del traffico*, realized by the municipal public transport - ATAC) that through a road graph represents equivalent vehicles/hour, actually transiting on the road, not just locally. Depending on these values and interfacing them with the most critical nodes of the roads (seen directly through targeted inspections at different times of the day) we have determined the most affected infrastructure networks by noise, combustion and particulate pollution.

Finally, for productive activities have been identified "charge" areas through a cross-examination between the pollution's level of the various activities with the number of employees (size of the business), according to the census section, inductively aggregating in families impacts (low, medium and high intensity). This process does not consider any abandoned production activities linked to the recent crisis, but more importantly, for technical and procedural needs, "spreads" over the census section the entire productive load, because it would be too complex succeed in locating every single industrial plant. Also in this case the approximation's area is acceptable for large-scale evaluations.

Once you have defined these parameters, we were able to determine critical areas (i.e. the contexts with the most significant levels of discomfort and pollution), on which is a priority action.

Referring to the ordinary urban analysis and interfaced them with the processing outlined above, the survey methodology involves a synthesis map, for the territorial synthetic evaluation, in terms of the critical and value elements.

In particular, overlapping polluting elements to the environment system (in terms of its ecological and landscape quality, variety and state of repair of uses, ...), to the settlement one (with an emphasis on the completeness or not of the functional and morphology structure in the residential blocks) and the relational one (Fig. 3).

It is possible to notice how there are urban settings with a particular population's density and at the same time a significant concentration of pollutants from transport (for equivalent vehicles/hour and critical infrastructure nodes). But not only. There are also more or less informal and/or semi-structured parts of blocks, marginal to the man-made environment and next to productive activities, relevant to the type of pollutant, number of employees, as well as the overall size (large areas waterproofed used for the loading and unloading of goods) and accessibility. Substantially the critical areas are defined relatively to the whole area and not in absolute terms, as results of overlapping quantitative parameters (maximum values of pollution and discomfort) and qualitative evaluations (green quality). The limits of the areas, although

indicative, are useful to identify the origin of the observed phenomena on which to intervene, and to take into account their variability. The achieved approximation is still consistent with the urban plan scale, according to the discipline statute (Mazza 1997) describes urban planning as approximate research). Contributing to this the imprecision of the tools and available data. Further analysis is performed at lower scale with appropriate simulation tools.



Fig. 3 – Representation of the anthropogenic load

Subsequently, and in parallel to collecting of ad hoc references, it is outlined an energy and environmental value process, in terms of

- entire urban sector (general layout of the study area with the preparation of a master plan according to three thematic analysis' levels - ecological and environment system, settlement system and relational one - interconnected each other in order to outline a holistic and systemic urban regeneration);
- thematic analysis (i.e. detail and critical evaluation and possible resolutions relating to the operational scales of reference that are considered more significant), in order to identify by priorities actions, able to exploit in the analyzed context the valuable elements and minimize the critical ones, identified in the previous phase synthesis.

A specific line of research also concerns the use of innovative graphic representations about the territorial aspect of the phenomena, with the aim of producing representative and evocative images, as well as useful to activate any participatory processes.

# 4 CONCLUSIONS

From the advance of research, and in particular from the comparison of methodological hypotheses with real situations, emerge different lines of development for the future. At least two of these need an in-depth knowledge to proceed in the methodological and operational research.

- Urban environment analysis collides with the detailed and disaggregated data's lack, especially in urban settlements areas, where you do not realistically make direct campaigns and field survey. That raises a need of simulation codes, on at least some important parameters (for example energy consumption and related emissions, not only connected to residential activities but also transport and production ones). Such simulators have to be both reliable (the level of approximation is within the degree of acceptability for an urban plan) and expeditious (easily usable with available data and also replicable in every situation). In this context, it is necessary an applied research, possibly in cooperation with other specific groups and experts, for simplifying prototype's development, adapting to our urban situations and producing quality cartographic tools, usable also in participatory processes. So it is necessary going deeper into the state of the art, about the pervasive and embedded systems (such as sensor), low cost and easy to use technologies, for direct and continuous measurements.
- The current deep economic crisis does not help in creating the conditions for an urban regeneration's start. The thrust of the housing market appears to have structurally weakened; it appears necessary, and in some ways can't be postponed, to follow other engines for urban regeneration, more closely to the contemporary city. In this sense, the eco-energy sector seems to have the potential to become, also because its significant and economic potentialities, its congruence with the stringent EU policies and because of opportunities in social involvement and inclusion.

It is however necessary recover the non-research and development in the field, mainly caused during a long period when the central energy system has locked up the local initiative. In this sense, it seems extremely important studying the settlement patterns' integration, based on widespread eco-energy systems, with participatory and inclusive social models, starting from the analysis of best practices and experiences, developed in other European countries.

The objective of the paper and the outlined search path is to contribute to broadening the debate and collaboration on the study of the environmental parameter in urban planning. It seems evident that the physiological evolution of what was called "democratic planning" cannot fail to pursue the quality of the urban environment as it is produced by the organization of settlements, in integration and synergy with the statutory originate contents.

# REFERENCES

Brown L. R. (2002), "Urbanistica e obesità", in *Eco-economy. Una nuova economia per la terra*, pagg. 240-254, Editori Piuniti

Campos Venuti G. (1987), La terza generazione dell'urbanistica, Franco Angeli.

Commissione delle Comunità Europee (2005), Comunicazione della Commissione al Consiglio, al Parlamento Europeo relativa ad una Strategia tematica sull'ambiente urbano, COM (2005) 718, (available on: http://eur-lex.europa.eu/smartapi/cgi/sga\_doc?smartapi!celexplus!prod!DocNumber&lg=it&type\_doc=COMfinal&an\_doc=2005&nu\_doc=718).

Commissione Europea (2011), Comunicazione della Commissione al Parlamento Europeo, al Consiglio, al Comitato economico e sociale europeo e al Comitato delle Regioni. Tabella di marcia verso un'Europa efficiente nell'impiego delle risorse, COM (2011) 571 (available on: http://eur-lex.europa.eu/LexUriServ/LexUriServ.do?uri=COM:2011: 0571:FIN:IT:PDF).

De Pascali, P. (2008), Città ed energia. La valenza energetica dell'organizzazione insediativa, Franco Angeli, Milano.

De Pascali, P., Alberti, V., De Ioris, D., Di Pasqua, G., Reginaldi, M. (2013), *Temi di sostenibilità eco-energetica per la riqualificazione urbana*, Franco Angeli, Milano.

De Pascali, P., Biscotto, E., De Ioris, D., Di Pasqua, G., Reginaldi, M. (2012), *La dimensione dell'energia nella pianificazione del territorio*, Orienta Edizioni, Roma.

Droege, P. (2008), La città rinnovabile. Guida completa ad una rivoluzione urbana, Edizioni Ambiente, Milano.

Dunham, J.E., Williamson, J. (2009), *Retrofitting suburbia, Urban design solutions for redesigning suburbs*, John Wiley & Sons, Inc.

ECORYS SCS Group (2011), FWC Sector Competitiveness Stidies N. B1/ENTR/06/054 - Sustanable Competitiveness of the Construction Sector. Final Report, The Netherlands (available on: http://ec.europa.eu/enterprise/sectors/construction/studies/sustainable-competitiveness\_en.htm).

European Environment Agency (2012), *Urban adaptation to climate change in Europe. Challenges and opportunities for cities together with supportive national and European policies*, EEA, Copenhagen (available on: http://www.eea.europa.eu/publications/urban-adaptation-to-climate-change/at\_download/file).

European Parliament (2014), *Mapping Smart Cities in the Eu* (available on: http://www.europarl.europa.eu/RegData/etudes/etudes/join/2014/507480/IPOL-ITRE\_ET%282014%29507480\_EN.pdf).

Farr, D. (2008), Sustainable Urbanism: Urban Design with Nature, John Wiley & Sons.

Mazza, I. (1997), Trasformazioni del piano, Franco Angeli, Milano.

Oke, T.R. (2006), Boundary layer climates, Routledge Taylor & Francis Group, II edition printed.

Rogora, A., Alessi, V. (a cura di) (2005), Il comfort ambientale negli spazi aperti, Edicom Edizioni.

Ratti, C. (2013), Smart City, Smart Citizen (Meet the Media Guru), Egea, Milano.

Sferra, A. S. (2013), Obiettivo "quasi zero". Un percorso verso la sostenibilità ambientale, Franco Angeli, Milano.

Thwaites, K., Porta, S., Romice, O., Greaves, M. (2007), *Urban sustainability through environmental design*, Routledge Taylor & Francis Group.

## **IMAGES SOURCES**

Figg. 1, 2, 3, 4: Students works from Course of urban recovery and requalification, resp. Prof. Paolo De Pascali, Sapienza, University of Rome.

# **AUTHORS' PROFILE**

Paolo De Pascali

Associate Professor in Urban Planning, Dipartimento di Pianificazione Design Tecnologia dell'architettura, Sapienza Università di Roma; Since 1983 Director of research institutes, responsible for research & innovation projects in national and European programs in the field of energy and settlements, member of committees and working groups.

Valentina Alberti

Architect and PhD student in Regional and Urban Planning, collaborates with the research group supervised by prof. P. De Pascali (Dep. PDTA, Sapienza – University of Rome) about energy in regional and urban planning's theme.

Daniela De Ioris

urban planner and PhD in Regional and Urban Planning, collaborates with the research group supervised by prof. P. De Pascali (Dep. PDTA, Sapienza – University of Rome) about energy in regional and urban planning's theme.

Michele Reginaldi

Architect and PhD student in Regional and Urban Planning, collaborates with the research group supervised by prof. P. De Pascali (Dep. PDTA, Sapienza – University of Rome) about energy in regional and urban planning's theme.