TeMA

Journal of Land Use, Mobility and Environment

This special issue collects a selection of peer-review papers presented at the 8th International Conference INPUT 2014 titled "Smart City: planning for energy, transportation and sustainability of urban systems", held on 4-6 June in Naples, Italy. The issue includes recent developments on the theme of relationship between innovation and city management and planning.

Tema is the Journal of Land use, Mobility and Environment and offers papers with a unified approach to planning and mobility. TeMA Journal has also received the Sparc Europe Seal of Open Access Journals released by Scholarly Publishing and Academic Resources Coalition (SPARC Europe) and the Directory of Open Access Journals (DOAJ).



and sustainability of the urban system



SMART CITY

PLANNING FOR ENERGY, TRANSPORTATION AND SUSTAINABILITY OF THE URBAN SYSTEM Special Issue, June 2014

Published by

Laboratory of Land Use Mobility and Environment
DICEA - Department of Civil, Architectural and Environmental Engineering
University of Naples "Federico II"

TeMA is realised by CAB - Center for Libraries at "Federico II" University of Naples using Open Journal System

Editor-in-chief: Rocco Papa print ISSN 1970-9889 | on line ISSN 1970-9870

Lycence: Cancelleria del Tribunale di Napoli, n° 6 of 29/01/2008

Editorial correspondence

Laboratory of Land Use Mobility and Environment
DICEA - Department of Civil, Architectural and Environmental Engineering
University of Naples "Federico II"
Piazzale Tecchio, 80
80125 Naples

web: www.tema.unina.it

e-mail: redazione.tema@unina.it



TeMA. Journal of Land Use, Mobility and Environment offers researches, applications and contributions with a unified approach to planning and mobility and publishes original inter-disciplinary papers on the interaction of transport, land use and environment. Domains include engineering, planning, modeling, behavior, economics, geography, regional science, sociology, architecture and design, network science, and complex systems.

The Italian National Agency for the Evaluation of Universities and Research Institutes (ANVUR) classified TeMA as scientific journals in the Areas 08. TeMA has also received the Sparc Europe Seal for Open Access Journals released by Scholarly Publishing and Academic Resources Coalition (SPARC Europe) and the Directory of Open Access Journals (DOAJ). TeMA is published under a Creative Commons Attribution 3.0 License and is blind peer reviewed at least by two referees selected among high-profile scientists by their competences. TeMA has been published since 2007 and is indexed in the main bibliographical databases and it is present in the catalogues of hundreds of academic and research libraries worldwide.

EDITOR-IN-CHIEF

Rocco Papa, Università degli Studi di Napoli Federico II, Italy

EDITORIAL ADVISORY BOARD

Luca Bertolini, Universiteit van Amsterdam, Netherlands Virgilio Bettini, Università luav di Venezia, Italy Dino Borri, Politecnico di Bari, Italy Enrique Calderon, Universidad Politécnica de Madrid, Spain Roberto Camagni, Politecnico di Milano, Italy Robert Leonardi, London School of Economics and Political Science, United Kingdom Raffaella Nanetti, College of Urban Planning and Public Affairs, United States Agostino Nuzzolo, Università degli Studi di Roma Tor Vergata, Italy Rocco Papa, Università degli Studi di Napoli Federico II, Italy

EDITORS

Agostino Nuzzolo, Università degli Studi di Roma Tor Vergata, Italy Enrique Calderon, Universidad Politécnica de Madrid, Spain Luca Bertolini, Universiteit van Amsterdam, Netherlands Romano Fistola, Dept. of Engineering - University of Sannio - Italy, Italy Adriana Galderisi, Università degli Studi di Napoli Federico II, Italy Carmela Gargiulo, Università degli Studi di Napoli Federico II, Italy Giuseppe Mazzeo, CNR - Istituto per gli Studi sulle Società del Mediterraneo, Italy

EDITORIAL SECRETARY

Rosaria Battarra, CNR - Istituto per gli Studi sulle Società del Mediterraneo, Italy Andrea Ceudech, TeMALab, Università degli Studi di Napoli Federico II, Italy Rosa Anna La Rocca, TeMALab, Università degli Studi di Napoli Federico II, Italy Enrica Papa, University of Amsterdam, Netherlands

Journal of Land Use, Mobility and Environment

This special issue of TeMA collects the papers presented at the 8th International Conference INPUT 2014 which will take place in Naples from 4th to 6th June. The Conference focuses on one of the central topics within the urban studies debate and combines, in a new perspective, researches concerning the relationship between innovation and management of city changing.



CONFERENCE COMMITTEE

Dino Borri, Polytechnic University of Bari, Italy
Arnaldo Cecchini, University of Sassari, Italy
Romano Fistola, University of Sannio, Italy
Lilli Gargiulo, University of Naples Federico II, Italy
Giuseppe B. Las Casas, University of Basilicata, Italy
Agostino Nuzzolo, University of Rome, Italy
Rocco Papa, University of Naples Federico II, Italy
Giovanni Rabino, Polytechnic University of Milan, Italy
Maurizio Tira, University of Brescia, Italy
Corrado Zoppi, University of Cagliari, Italy

SCIENTIFIC COMMITTEE

Emanuela Abis, University of Cagliari, Italy

Nicola Bellini, Institute of Management, Scuola Superiore Sant'Anna Pisa, Italy

Mariolina Besio Dominici, University of Genoa, Italy

Ivan Blecic, University of Sassari, Italy

Dino Borri, Polytechnic University of Bari, Italy

Grazia Brunetta, Polytechnic University of Turin, Italy

Roberto Busi, University of Brescia, Italy

Domenico Camarda, Polytechnic University of Bari, Italy

Michele Campagna, University of Cagliari, Italy

Arnaldo Cecchini, University of Sassari, Italy

Donatella Cialdea, University of Molise, Italy

Valerio Cutini, University of Pisa, Italy, Italy

Luciano De Bonis, University of Molise, Italy

Andrea De Montis, University of Sassari, Italy

Filippo de Rossi, University of Sannio (Dean of the University of Sannio), Italy

Lidia Diappi, Polytechnic University of Milan, Italy

Isidoro Fasolino, University of Salerno, Italy

Mariano Gallo, University of Sannio, Italy

Lilli Gargiulo, University of Naples Federico II, Italy

Roberto Gerundo, University of Salerno, Italy

Paolo La Greca, University of Catania, Italy

Giuseppe B. Las Casas, University of Basilicata, Italy

Robert Laurini, University of Lyon, France

Antonio Leone, Tuscia University, Italy

Anna Loffredo, Institute of Management, Scuola Superiore Sant'Anna Pisa, Italy

Silvana Lombardo, University of Pisa, Italy

Giovanni Maciocco, University of Sassari, Italy

Giulio Maternini, University of Brescia, Italy



Francesco Domenico Moccia, University of Naples Federico II, Italy Bruno Montella, University of Naples "Federico II" (Director of DICEA), Italy Beniamino Murgante, University of Basilicata, Italy Agostino Nuzzolo, University of Rome, Italy Sylvie Occelli, IRES Turin, Italy Rocco Papa, University of Naples Federico II, Italy Maria Paradiso, University of Sannio, Italy Domenico Patassini, IUAV, Venice, Italy Michele Pezzagno, University of Brescia, Italy Fulvia Pinto, Polytechnic University of Milan, Italy Giovanni Rabino, Polytechnic University of Milan, Italy Giuseppe Roccasalva, Polytechnic University of Turin, Italy Bernardino Romano, University of L'Aquila, Italy Francesco Russo, Mediterranean University Reggio Calabria, Italy Michelangelo Russo, University of Naples Federico II, Italy Ferdinando Semboloni, University of Firenze, Italy Agata Spaziante, Polytechnic University of Turin, Italy Michela Tiboni, University of Brescia, Italy Maurizio Tira, University of Brescia, Italy Simona Tondelli, University of Bologna, Italy Umberto Villano, University of Sannio (Director of DING), Italy Ignazio Vinci, University of Palermo, Italy Corrado Zoppi, University of Cagliari, Italy

LOCAL SCIENTIFIC COMMITTEE

Rosaria Battarra, ISSM, National Research Council, Italy Romano Fistola, DING, University of Sannio, Italy Lilli Gargiulo, DICEA, University of Naples Federico II, Italy Adriana Galderisi, DICEA, University of Naples Federico II, Italy Rosa Anna La Rocca, DICEA, University of Naples Federico II, Italy Giuseppe Mazzeo, ISSM, National Research Council, Italy Enrica Papa, University of Amsterdam, Netherlands

LOCAL ADMINISTRATIVE TEAM

Gennaro Angiello, TeMA Lab, University of Naples Federico II, Italy Gerardo Carpentieri, TeMA Lab, University of Naples Federico II, Italy Stefano Franco, TeMA Lab, University of Naples Federico II, Italy Laura Russo, TeMA Lab, University of Naples Federico II, Italy Floriana Zucaro, TeMA Lab, University of Naples Federico II, Italy



EIGHTH INTERNATIONAL CONFERENCE INPUT 2014

SMART CITY. PLANNING FOR ENERGY, TRANSPORTATION AND SUSTAINABILITY OF THE URBAN SYSTEM

This special issue of TeMA collects the papers presented at the Eighth International Conference INPUT, 2014, titled "Smart City. Planning for energy, transportation and sustainability of the urban system" that takes place in Naples from 4 to 6 of June 2014.

INPUT (Innovation in Urban Planning and Territorial) consists of an informal group/network of academic researchers Italians and foreigners working in several areas related to urban and territorial planning. Starting from the first conference, held in Venice in 1999, INPUT has represented an opportunity to reflect on the use of Information and Communication Technologies (ICTs) as key planning support tools. The theme of the eighth conference focuses on one of the most topical debate of urban studies that combines , in a new perspective, researches concerning the relationship between innovation (technological, methodological, of process etc..) and the management of the changes of the city. The Smart City is also currently the most investigated subject by TeMA that with this number is intended to provide a broad overview of the research activities currently in place in Italy and a number of European countries. Naples, with its tradition of studies in this particular research field, represents the best place to review progress on what is being done and try to identify some structural elements of a planning approach.

Furthermore the conference has represented the ideal space of mind comparison and ideas exchanging about a number of topics like: planning support systems, models to geo-design, qualitative cognitive models and formal ontologies, smart mobility and urban transport, Visualization and spatial perception in urban planning innovative processes for urban regeneration, smart city and smart citizen, the Smart Energy Master project, urban entropy and evaluation in urban planning, etc..

The conference INPUT Naples 2014 were sent 84 papers, through a computerized procedure using the website www.input2014.it . The papers were subjected to a series of monitoring and control operations. The first fundamental phase saw the submission of the papers to reviewers. To enable a blind procedure the papers have been checked in advance, in order to eliminate any reference to the authors. The review was carried out on a form set up by the local scientific committee. The review forms received were sent to the authors who have adapted the papers, in a more or less extensive way, on the base of the received comments. At this point (third stage), the new version of the paper was subjected to control for to standardize the content to the layout required for the publication within TeMA. In parallel, the Local Scientific Committee, along with the Editorial Board of the magazine, has provided to the technical operation on the site TeMA (insertion of data for the indexing and insertion of pdf version of the papers). In the light of the time's shortness and of the high number of contributions the Local Scientific Committee decided to publish the papers by applying some simplifies compared with the normal procedures used by TeMA. Specifically:

- Each paper was equipped with cover, TeMA Editorial Advisory Board, INPUT Scientific Committee, introductory page of INPUT 2014 and summary;
- Summary and sorting of the papers are in alphabetical order, based on the surname of the first author;
- Each paper is indexed with own DOI codex which can be found in the electronic version on TeMA website (www.tema.unina.it). The codex is not present on the pdf version of the papers.



SMART CITY PLANNING FOR ENERGY, TRANSPORTATION AND SUSTAINABILITY OF THE URBAN SYSTEM Special Issue, June 2014

Contents

1.	 The Plan in Addressing the Post Shock Conflicts 2009-2014. A First Balance Sheet of the Reconstruction of L'Aquila Fabio Andreassi, Pierluigi Properzi 			
2.	Assessment on the Expansion of Basic Sanitation Infrastructure. In the Metropolitan Area of Belo Horizonte - 2000/2010 Grazielle Anjos Carvalho	15-26		
3.	Temporary Dwelling of Social Housing in Turin. New Responses to Housing Discomfort Giulia Baù, Luisa Ingaramo	27-37		
4.	Smart Communities. Social Innovation at the Service of the Smart Cities Massimiliano Bencardino, Ilaria Greco	39-51		
5.	Online Citizen Reporting on Urban Maintenance: A Collection, Evaluation and Decision Support System Ivan Blečić, Dario Canu, Arnaldo Cecchini, Giuseppe Andrea Trunfio	53-63		
6.	Walkability Explorer. An Evaluation and Design Support Tool for Walkability Ivan Blečić, Arnaldo Cecchini, Tanja Congiu, Giovanna Fancello, Giuseppe Andrea Trunfio	65-76		
7.	Diachronic Analysis of Parking Usage: The Case Study of Brescia Riccardo Bonotti, Silvia Rossetti, Michela Tiboni, Maurizio Tira	77-85		
8.	Crowdsourcing. A Citizen Participation Challenge Júnia Borges, Camila Zyngier	87-96		
9.	Spatial Perception and Cognition Review. Considering Geotechnologies as Urban Planning Strategy Júnia Borges, Camila Zyngier, Karen Lourenço, Jonatha Santos	97-108		

10.	Dilemmas in the Analysis of Technological Change. A Cognitive Approach to Understand Innovation and Change in the Water Sector Dino Borri, Laura Grassini	109-127
11.	Learning and Sharing Technology in Informal Contexts. A Multiagent-Based Ontological Approach Dino Borri, Domenico Camarda, Laura Grassini, Mauro Patano	129-140
12.	Smartness and Italian Cities. A Cluster Analysis Flavio Boscacci, Ila Maltese, Ilaria Mariotti	141-152
13.	Beyond Defining the Smart City. Meeting Top-Down and Bottom-Up Approaches in the Middle Jonas Breuer, Nils Walravens, Pieter Ballon	153-164
14.	Resilience Through Ecological Network Grazia Brunetta, Angioletta Voghera	165-173
15.	ITS System to Manage Parking Supply: Considerations on Application to the "Ring" in the City of Brescia Susanna Bulferetti, Francesca Ferrari, Stefano Riccardi	175-186
16.	Formal Ontologies and Uncertainty. In Geographical Knowledge Matteo Caglioni, Giovanni Fusco	187-198
17.	Geodesign From Theory to Practice: In the Search for Geodesign Principles in Italian Planning Regulations Michele Campagna, Elisabetta Anna Di Cesare	199-210
18.	Geodesign from Theory to Practice: From Metaplanning to 2nd Generation of Planning Support Systems Michele Campagna	211-221
19.	The Energy Networks Landscape. Impacts on Rural Land in the Molise Region Donatella Cialdea, Alessandra Maccarone	223-234
20.	Marginality Phenomena and New Uses on the Agricultural Land. Diachronic and Spatial Analyses of the Molise Coastal Area Donatella Cialdea, Luigi Mastronardi	235-245
21.	Spatial Analysis of Urban Squares. 'Siccome Umbellico al corpo dell'uomo' Valerio Cutini	247-258

22.	Co-Creative, Re-Generative Smart Cities. Smart Cities and Planning in a Living Lab Perspective 2 Luciano De Bonis, Grazia Concilio, Eugenio Leanza, Jesse Marsh, Ferdinando Trapani	259-270
23.	The Model of Voronoi's Polygons and Density: Diagnosis of Spatial Distribution of Education Services of EJA in Divinópolis, Minas Gerais, Brazil Diogo De Castro Guadalupe, Ana Clara Mourão Moura	271-283
24.	Rural Architectural Intensification: A Multidisciplinar Planning Tool Roberto De Lotto, Tiziano Cattaneo, Cecilia Morelli Di Popolo, Sara Morettini, Susanna Sturla, Elisabetta Venco	285-295
25.	Landscape Planning and Ecological Networks. Part A. A Rural System in Nuoro, Sardinia Andrea De Montis, Maria Antonietta Bardi, Amedeo Ganciu, Antonio Ledda, Simone Caschili, Maurizio Mulas, Leonarda Dessena, Giuseppe Modica, Luigi Laudari, Carmelo Riccardo Fichera	297-307
26.	Landscape Planning and Ecological Networks. Part B. A Rural System in Nuoro, Sardinia Andrea De Montis, Maria Antonietta Bardi, Amedeo Ganciu, Antonio Ledda, Simone Caschili, Maurizio Mulas, Leonarda Dessena, Giuseppe Modica, Luigi Laudari, Carmelo Riccardo Fichera	309-320
27.	Sea Guidelines. A Comparative Analysis: First Outcomes Andrea De Montis, Antonio Ledda, Simone Caschili, Amedeo Ganciu, Mario Barra, Gianluca Cocco, Agnese Marcus	321-330
28.	Energy And Environment in Urban Regeneration. Studies for a Method of Analysis of Urban Periphery Paolo De Pascali, Valentina Alberti, Daniela De Ioris, Michele Reginaldi	331-339
29.	Achieving Smart Energy Planning Objectives. The Approach of the Transform Project llaria Delponte	341-351
30.	From a Smart City to a Smart Up-Country. The New City-Territory of L'Aquila Donato Di Ludovico, Pierluigi Properzi, Fabio Graziosi	353-364
31.	Geovisualization Tool on Urban Quality. Interactive Tool for Urban Planning Enrico Eynard, Marco Santangelo, Matteo Tabasso	365-375

32.	Visual Impact in the Urban Environment. The Case of Out-of-Scale Buildings Enrico Fabrizio, Gabriele Garnero	377-388
33.	Smart Dialogue for Smart Citizens: Assertive Approaches for Strategic Planning Isidoro Fasolino, Maria Veronica Izzo	389-401
34.	Digital Social Networks and Urban Spaces Pablo Vieira Florentino, Maria Célia Furtado Rocha, Gilberto Corso Pereira	403-415
35.	Social Media Geographic Information in Tourism Planning Roberta Floris, Michele Campagna	417-430
36.	Re-Use/Re-Cycle Territories: A Retroactive Conceptualisation for East Naples Enrico Formato, Michelangelo Russo	431-440
37.	Urban Land Uses and Smart Mobility Mauro Francini, Annunziata Palermo, Maria Francesca Viapiana	441-452
38.	The Design of Signalised Intersections at Area Level. Models and Methods Mariano Gallo, Giuseppina De Luca, Luca D'acierno	453-464
39.	Piano dei Servizi. Proposal for Contents and Guidelines Roberto Gerundo, Gabriella Graziuso	465-476
40.	Social Housing in Urban Regeneration. Regeneration Heritage Existing Building: Methods and Strategies Maria Antonia Giannino, Ferdinando Orabona	477-486
41.	Using GIS to Record and Analyse Historical Urban Areas Maria Giannopoulou, Athanasios P. Vavatsikos, Konstantinos Lykostratis, Anastasia Roukouni	487-497
42.	Network Screening for Smarter Road Sites: A Regional Case Attila Grieco, Chiara Montaldo, Sylvie Occelli, Silvia Tarditi	499-509
43.	Li-Fi for a Digital Urban Infrastructure: A Novel Technology for the Smart City Corrado lannucci, Fabrizio Pini	511-522
44.	Open Spaces and Urban Ecosystem Services. Cooling Effect towards Urban Planning in South American Cities Luis Inostroza	523-534



45.	From RLP to SLP: Two Different Approaches to Landscape Planning Federica Isola, Cheti Pira	535-543
46.	Revitalization and its Impact on Public. Space Organization A Case Study of Manchester in UK, Lyon in France and Łódź in Poland Jarosław Kazimierczak	545-556
47.	Geodesign for Urban Ecosystem Services Daniele La Rosa	557-565
48.	An Ontology of Implementation Plans of Historic Centers: A Case Study Concerning Sardinia, Italy Sabrina Lai, Corrado Zoppi	567-579
49.	Open Data for Territorial Specialization Assessment. Territorial Specialization in Attracting Local Development Funds: an Assessment. Procedure Based on Open Data and Open Tools Giuseppe Las Casas, Silvana Lombardo, Beniamino Murgante, Piergiuseppe Pontrandolfi, Francesco Scorza	581-595
50.	Sustainability And Planning. Thinking and Acting According to Thermodinamics Laws Antonio Leone, Federica Gobattoni, Raffaele Pelorosso	597-606
51.	Strategic Planning of Municipal Historic Centers. A Case Study Concerning Sardinia, Italy Federica Leone, Corrado Zoppi	607-619
52.	A GIS Approach to Supporting Nightlife Impact Management: The Case of Milan Giorgio Limonta	621-632
53.	Dealing with Resilience Conceptualisation. Formal Ontologies as a Tool for Implementation of Intelligent Geographic Information Systems Giampiero Lombardini	633-644
54.	Social Media Geographic Information: Recent Findings and Opportunities for Smart Spatial Planning Pierangelo Massa, Michele Campagna	645-658
55.	Zero Emission Mobility Systems in Cities. Inductive Recharge System Planning in Urban Areas Giulio Maternini, Stefano Riccardi, Margherita Cadei	659-669

56.	Urban Labelling: Resilience and Vulnerability as Key Concepts for a Sustainable Planning Giuseppe Mazzeo	671-682
57.	Defining Smart City. A Conceptual Framework Based on Keyword Analysis Farnaz Mosannenzadeh, Daniele Vettorato	683-694
58.	Parametric Modeling of Urban Landscape: Decoding the Brasilia of Lucio Costa from Modernism to Present Days Ana Clara Moura, Suellen Ribeiro, Isadora Correa, Bruno Braga	695-708
59.	Smart Mediterranean Logics. Old-New Dimensions and Transformations of Territories and Cites-Ports in Mediterranean Emanuela Nan	709-718
60.	Mapping Smart Regions. An Exploratory Approach Sylvie Occelli, Alessandro Sciullo	719-728
61.	Planning Un-Sustainable Development of Mezzogiorno. Methods and Strategies for Planning Human Sustainable Development Ferdinando Orabona, Maria Antonia Giannino	729-736
62.	The Factors Influencing Transport Energy Consumption in Urban Areas: a Review Rocco Papa, Carmela Gargiulo, Gennaro Angiello	737-747
63.	Integrated Urban System and Energy Consumption Model: Residential Buildings Rocco Papa, Carmela Gargiulo, Gerardo Carpentieri	749-758
64.	Integrated Urban System and Energy Consumption Model: Public and Singular Buildings Rocco Papa, Carmela Gargiulo, Mario Cristiano	759-770
65.	Urban Smartness Vs Urban Competitiveness: A Comparison of Italian Cities Rankings Rocco Papa, Carmela Gargiulo, Stefano Franco, Laura Russo	771-782
66.	Urban Systems and Energy Consumptions: A Critical Approach Rocco Papa, Carmela Gargiulo, Floriana Zucaro	783-792
67.	Climate Change and Energy Sustainability. Which Innovations in European Strategies and Plans Rocco Papa, Carmela Gargiulo, Floriana Zucaro	793-804



68.	Bio-Energy Connectivity And Ecosystem Services. An Assessment by Pandora 3.0 Model for Land Use Decision Making Raffaele Pelorosso, Federica Gobattoni, Francesco Geri, Roberto Monaco, Antonio Leone	805-816
69.	Entropy and the City. GHG Emissions Inventory: a Common Baseline for the Design of Urban and Industrial Ecologies Michele Pezzagno, Marco Rosini	817-828
70.	Urban Planning and Climate Change: Adaptation and Mitigation Strategies Fulvia Pinto	829-840
71.	Urban Gaming Simulation for Enhancing Disaster Resilience. A Social Learning Tool for Modern Disaster Risk Management Sarunwit Promsaka Na Sakonnakron, Pongpisit Huyakorn, Paola Rizzi	841-851
72.	Visualisation as a Model. Overview on Communication Techniques in Transport and Urban Planning Giovanni Rabino, Elena Masala	853-862
73.	Ontologies and Methods of Qualitative Research in Urban Planning Giovanni Rabino	863-869
74.	City/Sea Searching for a New Connection. Regeneration Proposal for Naples Waterfront Like an Harbourscape: Comparing Three Case Studies Michelangelo Russo, Enrico Formato	871-882
75.	Sensitivity Assessment. Localization of Road Transport Infrastructures in the Province of Lucca Luisa Santini, Serena Pecori	883-895
76.	Creating Smart Urban Landscapes. A Multimedia Platform for Placemaking Marichela Sepe	897-907
77.	Virtual Power Plant. Environmental Technology Management Tools of The Settlement Processes Maurizio Sibilla	909-920
78.	Ecosystem Services and Border Regions. Case Study from Czech – Polish Borderland Marcin Spyra	921-932
79.	The Creative Side of the Reflective Planner. Updating the Schön's Findings Maria Rosaria Stufano Melone, Giovanni Rabino	933-940



80.	Achieving People Friendly Accessibility. Key Concepts and a Case Study Overview Michela Tiboni, Silvia Rossetti	941-951
81.	Planning Pharmacies: An Operational Method to Find the Best Location Simona Tondelli, Stefano Fatone	953-963
82.	Transportation Infrastructure Impacts Evaluation: The Case of Egnatia Motorway in Greece Athanasios P. Vavatsikos, Maria Giannopoulou	965-975
83.	Designing Mobility in a City in Transition. Challenges from the Case of Palermo Ignazio Vinci, Salvatore Di Dio	977-988
84.	Considerations on the Use of Visual Tools in Planning Processes: A Brazilian Experience Camila Zyngier, Stefano Pensa, Elena Masala	989-998



Journal of Land Use, Mobility and Environment


TeMA INPUT 2014 Print ISSN 1970-9889, e- ISSN 1970-9870

DOI available on the online version

Licensed under the Creative Commons Attribution Non Commercial License 3.0 www.tema.unina.it SPECIAL ISSUE

Eighth International Conference INPUT Smart City - Planning for Energy, Transportation and Sustainability of the Urban System

Naples, 4-6 June 2014



NETWORK SCREENING FOR SMARTER ROAD SITES

A REGIONAL CASE

ATTILA GRIECO, CHIARA MONTALDO, SYLVIE OCCELLI, SILVIA TARDITI

Centro di Monitoraggio Regionale della Sicurezza Stradale –Ires Piemonte e-mail: info@sicurezzastradalepiemonte.it www.sicurezzastradalepiemonte.it

ABSTRACT

Road safety has been a main societal and policy issue in many European countries since the early years of last decade. After the 2000-2010 Road Safety Programme launched by the European Commission, in 2011 the Commission adopted the new 2020 programme, even more demanding than the previous.

As the societal consequences of road casualties are increasingly perceived as a core dimension of smart mobility, road safety system is now facing new challenges. Current mobility shifts to softer and greener transportation means raise new safety concerns for an increasingly larger share of vulnerable road users. The need to integrate road safety requirements with other residential, mobility, and environmental policies calls for a more detailed understanding of the phenomenon at different spatial levels and with different observation lenses.

The pilot study described in this paper is a contribution to this end.

It aims at identifying the accident prone sites of the regional road network to help prioritizing safety interventions, by the regional administration having road planning responsibilities.

The study develops a screening approach to select hazardous road locations, outside urban premises, from the Piedmont provincial and state roads. The most recent data for the 2010-2012 years were considered, drawn from the ISTAT road accident database, managed by the CMRSS.

The procedure consists of the following steps: identification of the elementary road sections to be screened, through a GIS analysis; definition of the screening groups (road sections have been subdivided in 4 length classes); definition of the selection criteria, with two severity thresholds based on the crash density; classification of the elementary road sections by severity thresholds.

KEYWORDS

Road Safety, Road network screening, Regional monitoring centre, Crash data

1 INTRODUCTION

Since the launching of the 2000 Road Safety Programme by the European Commission, road safety has become a main societal and policy issue in most European countries. By 2010, the final year of that programme, several policy initiatives at national and regional levels were carried out and road deaths considerably reduced, although the target of halving road deaths was not achieved.

In 2011, the Commission adopted the 2020 programme which aims, as the earlier one, to cut by half road deaths in Europe by the end of the decade. It also sets out a mix of initiatives, focusing on improving vehicle safety, the safety of infrastructure and road users' behavior.

In Italy, improvements in road safety between 2001 and 2010 have been significant: road deaths reduced by 43%, and a decrease in the number of accidents was recorded for the first time.

The European initiatives had a main role in stimulating research on the various aspects involved in road safety, concerning road users, vehicles and infrastructures (see the DG move website 1). They raised questions of data availability and comparability across countries and helped to establish a European road safety observatory², stimulating similar initiatives at national and regional levels.

In Italy, for example, an inter-institutional agreement was signed which involved representatives of the Transport, Health and Defense Ministries, as well as of the National Statistical Office (ISTAT) and local government Associations (ANCI and UPI)3. It made it possible for sub national governmental bodies to directly engage in road safety monitoring activities, seeing to the data gathering and quality control operations, as well as to the analysis of the collected evidence.

Road safety research is now facing new challenges. As the societal consequences of road casualties are increasingly perceived as a core dimension of smart mobility, it is realized that approaches currently used to probe into road casualties need refinement both on the methodological and practical grounds (see Hakkert and Braimaster 2002; Maibach et al. 2008; OECD/International Transport Forum 2008, Antoniou and Yannis 2012).

This is even more apparent at local level, where primary responsibilities to take actions for road safety usually lie. Many indicators conventionally used in studying road accidents, in fact, need to be detailed or better specified according to situated contexts in order to support stakeholders in identifying effective countermeasures.

The study discussed in this paper is a contribution in this direction. Its motivations stem from the activities carried out by the Piedmont Road Safety Monitoring Center (RSMS) (see Boero et al. 2010, Occelli, 2013), which has a main commitment to provide road safety evidence and research support to regional stakeholders.

More specifically, the study aims at identifying the accident prone sites of the regional road network to help prioritizing safety interventions, by the regional administration having road planning responsibilities. In the following, section 2 describes the pilot approach to road screening which has been investigated in the study region. Section 3 presents the main results of its application and comments on the findings. Finally, section 4 makes some general recommendations for next research steps.

¹ http://ec.europa.eu/transport/road_safety/index_en.htm.

² http://www.erso.eu.

³ http://www.sicurezzastradalepiemonte.it/it/documentazione/normativa/italia/Protocollo%20intesa %202011.pdf.

2 AN APPROACH TO ROAD SCREENING AT REGIONAL LEVEL

2.1 BACKGROUND

Improving road crash data gathering and reporting have been at the core of the RSMS activities since its establishment. As a result, the regional road crash database has progressively got better over time, and the quality of casualty and location data considerably improved as well. Reliable information about the location of a crash event is a fundamental requirement in any approach meant to identify road sites where countermeasures have to be realized.

This is the main goal of network screening which aims at selecting from a large number of road sites (including intersections and sections), a relatively small subgroup which merit deeper investigation from an engineer and/or economic point of view (Hawer *et al.* 2002; Cheng and Washington 2008).

Network screening is the first stage in the development of appropriate and cost-effective treatments to reduce the frequency or severity of accidents. As shown in Fig. 1, the overall process for site improvement consists of three stages (Hawer *et al.* 2002): a) examination of the road network in order to obtain a list of sites ranked in order of priority, which will be subsequently subjected to Detailed Engineering/Economic Studies (DES); b) generation of "prospectively cost-effective" projects, based on DESs and c) evaluation of the road screening methods and DESs.

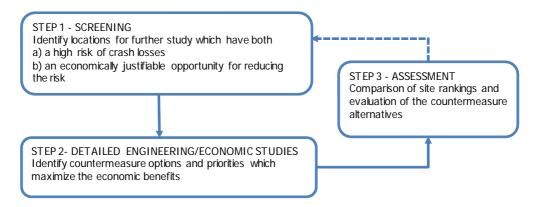


Fig. 1 Main stages in approaches to road site improvement

The present study develops a screening approach to select hazardous road locations, outside urban premises, from the Piedmont provincial and state roads, which are under the jurisdiction of regional and national authorities. Municipal roads and highways are therefore excluded from the analysis.

The information basis is drawn from the ISTAT road accident database for Piedmont, managed by the CMRSS. It stores the elementary crash data collected by the police since 1978, through a data gathering protocol which records information concerning people injured, vehicles involved, and rescue team, type of crash, accident likely causes, and crash location.

The latter, in particular, is specified according to several descriptors such as road type, municipality code, road site (intersection or section), premise (in urban or rural area), address, and more recently geo-code coordinates. The most recent data for the 2010-2012 years were considered; they account for about 20% of the crashes which occurred in the region in that period and were responsible for more than 40% of the deaths.

2.2 THE PROCEDURE

The approach is motivated by institutional responsibility in managing road infrastructure. It extends an earlier investigation of hazardous roads (see CMRSS 2013), although it has still to be considered as a work in progress in the development of road screening approaches at regional level.

The implemented procedure exploits the existing material and namely the crash information basis, mentioned above, and a descriptive profile of road sections obtained by means of a GIS analysis of the regional road network. Other information often used in road screening techniques such as the road functional level, accident exposure level or risk was not available. The procedure consists of the following steps:

- A. Identification of the elementary road sections to be screened. These are identified through a GIS analysis as the extra-urban road sections delimited by municipal boundaries. By considering the road name, municipality code, and specification of premise, road crashes in the 2010-2012 are assigned to the identified road sections (see CMRSS 2011). Besides its ID (formed by joining the road and municipal code), an elementary road section has three type of descriptors: i) spatial indicators such as length and population density of the municipality in which the tract is situated; ii) accident variables, such as the total number of crashes, and casualties, the number of accidents and casualties by road users, type of collision and site; iii) accident indicators such as crash density, defined as the ratio between number of crashes and section length.
- B. Definition of the screening groups. Road sections have been ordered by increasing length and the resulting ranking subdivided in 4 length classes, according to a twofold criterion of having meaningful length classes and a balanced distribution of the number of road sections in each group. The elementary road sections are then classified according to these length classes.
- C. Definition of the selection criteria: severity thresholds on the crash density. Within each screening group the Crash Density Mean (CDM) is computed. Because of the high variability in the end to end of road sections, two severity thresholds are distinguished taking into account the value of the Standard Deviation (SD) of the crash density in each group. T2, the higher threshold value is calculated as CDM+SD, and, T1, the lower one, as CDM+SD/2.
- D. Classification of the elementary road sections by severity thresholds. For each reference groups, the
 elementary road sections are then classified according to a threefold value, S0, S1 and S2, depending if
 their crash density value is less then T1, between T1 and T2 or higher than T2, respectively.

Table 1 below outlines the road safety descriptive profile for the 4 screening groups, obtained from the A-C steps of the adopted procedure. Not unexpectedly, longer road sections (screening group 4) account for the largest share of crashes (44%) and for nearly half of those occurring in the most densely populated areas.

Screening groups. Length classes (km)	N. road sections	N. Crashes	N. Deaths	N. Injured	% Crash by less than 150 in/skm	population of from 150 to 500 inh/skm	lensity greater than 500 inh/skm
1) shorter than 1,5	435	934	57	1425	10%	14%	19%
2) from 1,5 to 2,5	452	1310	68	2016	18%	21%	12%
3) from 2,5 to 4,1	452	1706	121	2660	28%	22%	20%
4) longer than 4,1	452	3120	184	4967	43%	43%	49%
Total	1791	7070	430	11068	100%	100%	100%

Tab. 1 Descriptive account of the Piedmont road sections by screening groups

Crash density and severity thresholds, however, have maximum values in the screening group concentrating the shortest road sections, see Fig.2. Longer or moderately long road sections (screening groups 3 and 4) have relatively lower values of crash density and severity thresholds.

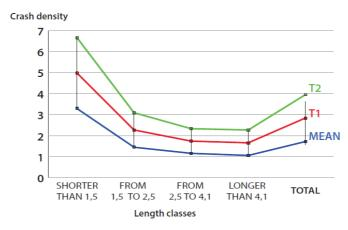


Fig. 2 Mean crash density and severity thresholds by screening groups (length classes) and for the overall network

3 RESULTS OF THE SCREENING PROCEDURE

3.1 AN OVERVIEW

The results of the above procedure can be appreciated from a twofold perspective. First, from an analytic point of view they allow us to outline a multi faceted profile of the hazardous situations of the regional road network. Second, on the operational ground they make it possible to draw a list of road sections filtered by severity thresholds which can inform more detailed analysis.

The analytic focus, in particular, shows that, overall, 34% of the Piedmont road sections are S1 hazardous, and concentrate 13% of crashes. Only 10 out of 100 road sections are S2 unsafe but these account for 36% of accidents. As shown in Fig. 3, the largest share of the most dangerous (S2) road sections belong to the group with longer road sections.

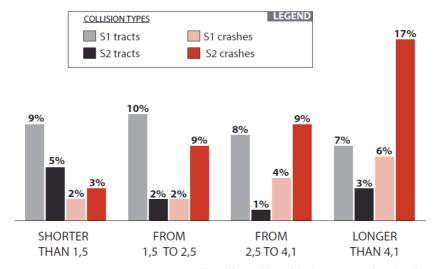


Fig. 3 Share of S1 and S2 dangerous road sections by road length classes

A comparison of the crash distribution by type of collision for the unsafe road sections (S2) and the safe ones (S0), Fig.4, reveals that head-on collisions tend to concentrate on medium length road sections. Front-side collisions and sliding accidents occur to a larger extent on longer road sections.



Fig. 4 S2 crash concentration index by type of collision and road length classes

Crashes involving vulnerable road users (pedestrians, cyclists and motorcyclists) account for 18% of the accidents occurring on S2 road sections, Tab.2. The percentage is rather homogeneous across the reference groups, although slightly higher for the shorter road sections.

Motorcyclists account for the largest share of crashes involving vulnerable road users (70%). This is even larger within the screening group including longer road sections.

	Number of crashes					% crashe	es .
Reference goups. Length classes (km)	All road sections (a)	On S2 road sections (b)	Vulnerable road users on S2 road sections (c)	Motorcyclists on S2 road sections (d)	S2 (b/a)	S2 vulnerable road users (c/b)	S2 Motorcyclists (d/c)
shorter than 1,5	934	231	47	30	25%	20,3%	63,8%
from 1,5 to 2,5	1310	516	90	58	39%	17,4%	64,4%
from 2,5 to 4,1	1706	632	122	86	37%	19,3%	70,5%
longer than 4,1	3120	1193	208	154	38%	17,4%	74,0%
Total	7070	2572	467	328	36%	18,2%	70,2%

Tab.2 Shares of crashes for vulnerable road users (pedestrians, cyclists and motorcyclists) and for motorcyclists by screening groups

An overview of the location of the unsafe road sections is offered in the map of Fig.5, where the population density by municipality is also shown. The map reveals a concentration of the most dangerous road sections (S2) in high density municipalities and particularly in the metropolitan area. One out of 4 of the accidents occurring on the most unsafe road sections are in high density areas.

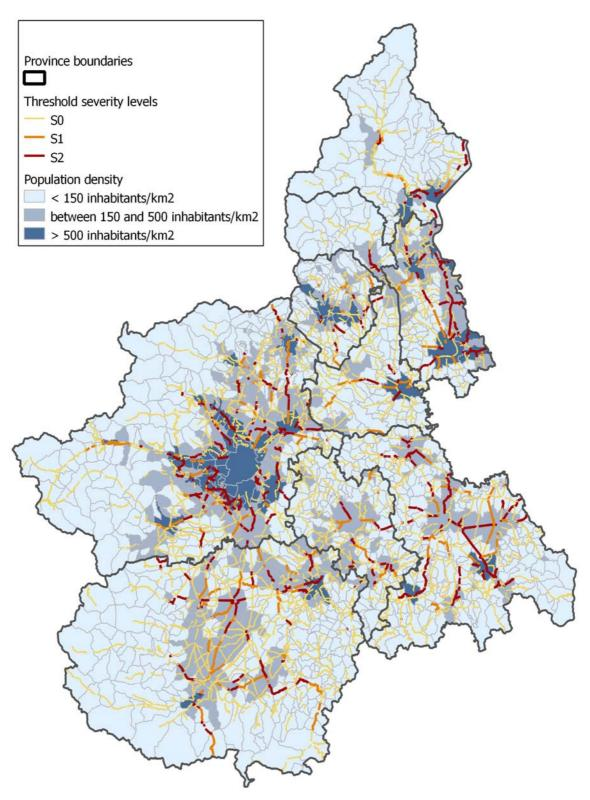


Fig. 5. Unsafe road sections by severity thresholds on the Piedmont road network (2010-2012)

3.2 A FOCUS ON THE MOST UNSAFE ROAD

The first 10 most hazardous road sections ranked by number of accidents is presented in Tab.3.

Road ID	Municipality code	reference group	population density (inh/km²)	crash density (N. crashes/km)	N.Crashes	N. Deaths	N. Injured
006SP010	006003	4	439,6	7,2	109	2	193
006SP035bis	006114	4	500,1	10,2	54	1	85
001SP143	001171	4	1011,1	7,4	43	1	66
004SP020	004215	4	188,9	4,4	43	3	67
103SS034	103072	4	8,808	6,7	38	0	64
003SP011	003149	4	519,3	5,3	38	1	54
001SP002	001063	2	639,7	20,0	37	0	50
004SP662	004215	4	188,9	4,3	35	1	73
001SP006	001194	4	452,7	7,2	33	2	61
004SP007	004029	3	487,5	8,4	32	3	55

Tab. 3 The 10 most unsafe road sections (S2) by number of crashes

In order to appreciate the potential of the tested procedure in the following a diagnostic profile for the road on the top of the ranking is summarized in Tab.4.

SP 10 - ALESSANDRIA	Total	S0	S1	S2
N. crashes	177	9	0	168
Injured	288	12	0	276
Dead	5	0	0	5
Length (km)	39,1	8,1	0	29,8
N. road sections	7	2	0	4
Crash density (crashes/km)	3,63	1,16	0	4,87
Collision Types:				
Head crash	6	1	0	5
Head-side crash	37	1	0	36
Collision	65	5	0	60
Sliding	32	1	0	31
Crashes at intersection	35%	33%	0	35%

Tab. 4 Descriptive profile of SP 10 road in Alessandria province (2010-2012)

An examination of the types of crash collision can be appreciated by comparing their distribution on the whole SP10 road and on the S2 sections, Fig. 6.

Four collision types are considered: head crash, head-side crash, collision and sliding. Distribution of crashes is made by comparing the SP10 as a whole with the totality of the provincial roads of the region, and then the more dangerous sections of SP10 (S2) with the totality of dangerous stretches of the entire region. The distribution of whole SP10 reflects the distribution of the sections belonging to thresholds S2; a comparison with the region shows a greater concentration of collisions in SP10 road.

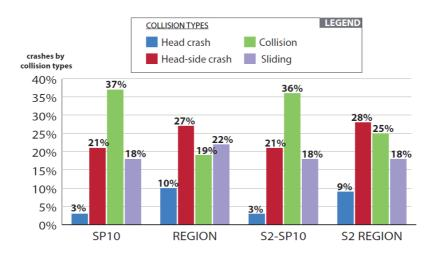


Fig. 6. Crash distribution by collision types on SP10 road and its sections

Fig. 7 shows the four municipalities which are crossed by the S2 road sections. It allows us to visualize that the most dangerous sections belongs to Alessandria. This tract is the longest and has the highest value of the density crash.

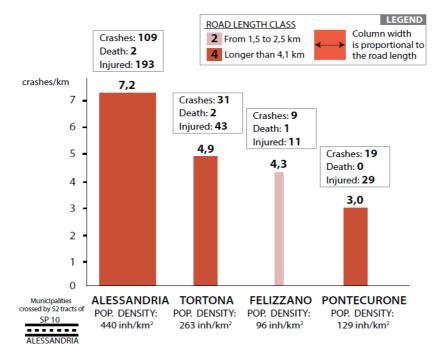


Fig. 7. Municipalities crossed by S2 tracts belonging to SP10 road

This kind of statistical overview can be complemented by a GIS visualization of the crashes provided by the TWIST GIS application. An example is shown in Fig. 8 which visualizes the road sections of SP10 connecting the municipality of Alessandria with that of Tortona.

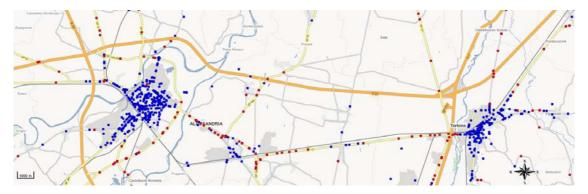


Fig. 7. Crashes on SP10 between the municipality of Alessandria and Tortona. The red dots represent the crashes on extra-urban provincial roads. Only crashes which have been geo-referenced are shown

4 CONCLUDING REMARKS

Nowadays, the need to integrate the demands of road safety with the other territorial policies, with mobility and environmental issues requires a deeper understanding of the phenomenon at different spatial levels and with different points of view.

The transition to softer mobility styles and greener means of transport raises new concerns about the safety of an increasing proportion of vulnerable road users (pedestrians, cyclists, motorbike and moped riders).

In the current framework of increasingly limited economic resources, it becomes essential to implement effective screening procedures to identify dangerous roads, in order to select a list of sites ranked in priority order to conduct a more detailed engineering and economic investigation.

The pilot study described in this paper is a contribution to that goal.

Of course, additional research is required to establish the basis for a systemic approach oriented to road safety and for the development of effective network screening techniques.

According to the adopted selection procedure about 200 unsafe road sections have been detected, far too many to allow us to carry out a deeper investigation. It will be therefore necessary to sharp the approach and identify more selective filtering criterion.

This calls for a refinement of the network screening technique, to avoid mis-allocation of resources due to the randomness of accident counts. It further requires building a firmer background of the network profiles in the region against which to appreciate the results of the network screening procedures by the different stakeholders.

In this regard other information should be used to support the analysis: in addition to the population density, used here, it is possible to analyze the types of accidents, the morphology of the areas crossed, the vehicular traffic flows (when available), the social costs of accidents, and other variables.

REFERENCES

Antoniou, C., Yannis, G. (2012), Assessment of Exposure Proxies for Macroscopic Road Safety Prediction, National Technical University of Athens, Zografou Campus.

Boero, A., Grieco A., Montaldo, C., Occelli, S., Tarditi S.(2010), "Un sistema informativo in azione: il caso di TWIST", In Las Casas G., Pontrandolfi P., Murgante B. (eds.), *Informatica e Pianificazione Urbana e Territoriale, Atti della Sesta Conferenza Nazionale INPUT 2010*, Vol.1 Libria, Melfi, 15-24.

Cheng, W., Washington, S. (2008), "New Criteria for Evaluating Methods of Identifying Hot Spots", *Transportation Research Record: Journal of the Transportation Research Board*, 2083, 76-85.

CMRSS (2011), Metodologia e procedure per analisi di incidentalità e di sicurezza delle strade: una rassegna introduttiva, http://www.sicurezzastradalepiemonte.it/it/documentazione/testiCMR/metodologia_analisi_strade.pdf.

CMRSS (2013), Criticità incidentale sulle strade piemontesi: un'analisi nel triennio 2010-2012, http://www.sicurezzastradalepiemonte.it/it/documentazione/testiCMR/CMRSS-Strade_critiche2013.pdf.

Hakkert, A.S., Braimaster, L. (2002), *The uses of exposure and risk in road safety studies*, SNOV Institute for Road Saefty Research, Ledidschendam.

Hauer, E., Kononov, J., Allery, B., Griffith, M, Pagination, S. (2002), "Screening the Road Network for Sites with Promise", *Transportation Research Record*, 17(84), 27-32.

Jost, G., Allsop, R., Steriu, M. (2013), Back on track to reach the EU 2020 Road Safety Target? 7th Road Safety PIN Report, ETSC. http://www.etsc.eu/documents/PIN_Annual_report_2013_web.pdf.

Maibach, M., Schreyer, C., Sutter, D., van Essen, H.P., Boon, B.H., Smokers, R., Schroten, A., Doll, C., Pawlowska, B., Bak, M. (2008), *Handbook on estimation of external costs in the transport sector*, CE Delft Solutions for environment, economy and technology www.ce.nl.

Occelli, S. (2013), "Monitoring Road Safety in an Information Wired Environment", NETCOM, 26(3/4), 201-220.

OECD / International Transport Forum (2008), *Towards Zero: Ambitious Road Safety Targets and the Safe System Approach*, OECD/ITF, Paris.

IMAGES SOURCES

Fig. 1: ISTAT and Regione Piemonte.

Figg. 2, 3, 4, 5, 6, 7, 8: processing CMRSS on ISTAT data.

AUTHORS' PROFILE

Attila Grieco

He has a 1st degree in Economy, Territory and Environment and a 2nd degree in Political Science. Researcher, data analist, journalist and scientist in information design, he works at the Piedmont Institute of the Socio-Economic Research Institute, where he collaborates with the Piedmont Road Safety Monitoring Center since 2008.

Chiara Montaldo

She has a degree and PhD in Architecture and Regional Planning. She works since 2001 on issues of sustainable mobility and road safety, at first at Turin Polytechnic, then at the Piedmont Institute of the Socio-Economic Research Institute, where she collaborates with the Piedmont Road Safety Monitoring Center since its establishment, in 2007.

Sylvie Occelli

She holds a laurea in Architecture and Regional Planning. In 1987 she joined the Piedmont Institute of the Socio-Economic Research Institute where she currently leads a research unit aimed at fostering innovation in public administrations. She has published in various fields of regional science, ranging from housing, transportation, mobility urban modeling and spatial analysis. Current research interests include: road safety policy, socio-technical systems, ICT and regional development and the role of model-based activity as a way to support modernization in policy practices.

Silvia Tarditi

She holds a laurea in Architecture and Regional Planning. She works since 2004 on GIS systems and management of data processing, at first at Turin Polytechnic, then at Piedmont Institute of the Socio-Economic Research Institute, where she collaborates with the Piedmont Road Safety Monitoring Center since 2008.