## TeMA

Journal of Land Use, Mobility and Environment

This special issue collects a selection of peer-review papers presented at the 8th International Conference INPUT 2014 titled "Smart City: planning for energy, transportation and sustainability of urban systems", held on 4-6 June in Naples, Italy. The issue includes recent developments on the theme of relationship between innovation and city management and planning.

Tema is the Journal of Land use, Mobility and Environment and offers papers with a unified approach to planning and mobility. TeMA Journal has also received the Sparc Europe Seal of Open Access Journals released by Scholarly Publishing and Academic Resources Coalition (SPARC Europe) and the Directory of Open Access Journals (DOAJ).



and sustainability of the urban system



## **SMART CITY**

# PLANNING FOR ENERGY, TRANSPORTATION AND SUSTAINABILITY OF THE URBAN SYSTEM Special Issue, June 2014

## Published by

Laboratory of Land Use Mobility and Environment
DICEA - Department of Civil, Architectural and Environmental Engineering
University of Naples "Federico II"

TeMA is realised by CAB - Center for Libraries at "Federico II" University of Naples using Open Journal System

Editor-in-chief: Rocco Papa print ISSN 1970-9889 | on line ISSN 1970-9870

Lycence: Cancelleria del Tribunale di Napoli, n° 6 of 29/01/2008

## **Editorial correspondence**

Laboratory of Land Use Mobility and Environment
DICEA - Department of Civil, Architectural and Environmental Engineering
University of Naples "Federico II"
Piazzale Tecchio, 80
80125 Naples

web: www.tema.unina.it

e-mail: redazione.tema@unina.it



TeMA. Journal of Land Use, Mobility and Environment offers researches, applications and contributions with a unified approach to planning and mobility and publishes original inter-disciplinary papers on the interaction of transport, land use and environment. Domains include engineering, planning, modeling, behavior, economics, geography, regional science, sociology, architecture and design, network science, and complex systems.

The Italian National Agency for the Evaluation of Universities and Research Institutes (ANVUR) classified TeMA as scientific journals in the Areas 08. TeMA has also received the Sparc Europe Seal for Open Access Journals released by Scholarly Publishing and Academic Resources Coalition (SPARC Europe) and the Directory of Open Access Journals (DOAJ). TeMA is published under a Creative Commons Attribution 3.0 License and is blind peer reviewed at least by two referees selected among high-profile scientists by their competences. TeMA has been published since 2007 and is indexed in the main bibliographical databases and it is present in the catalogues of hundreds of academic and research libraries worldwide.

## **EDITOR-IN-CHIEF**

Rocco Papa, Università degli Studi di Napoli Federico II, Italy

## EDITORIAL ADVISORY BOARD

Luca Bertolini, Universiteit van Amsterdam, Netherlands Virgilio Bettini, Università luav di Venezia, Italy Dino Borri, Politecnico di Bari, Italy Enrique Calderon, Universidad Politécnica de Madrid, Spain Roberto Camagni, Politecnico di Milano, Italy Robert Leonardi, London School of Economics and Political Science, United Kingdom Raffaella Nanetti, College of Urban Planning and Public Affairs, United States Agostino Nuzzolo, Università degli Studi di Roma Tor Vergata, Italy Rocco Papa, Università degli Studi di Napoli Federico II, Italy

## **EDITORS**

Agostino Nuzzolo, Università degli Studi di Roma Tor Vergata, Italy Enrique Calderon, Universidad Politécnica de Madrid, Spain Luca Bertolini, Universiteit van Amsterdam, Netherlands Romano Fistola, Dept. of Engineering - University of Sannio - Italy, Italy Adriana Galderisi, Università degli Studi di Napoli Federico II, Italy Carmela Gargiulo, Università degli Studi di Napoli Federico II, Italy Giuseppe Mazzeo, CNR - Istituto per gli Studi sulle Società del Mediterraneo, Italy

## **EDITORIAL SECRETARY**

Rosaria Battarra, CNR - Istituto per gli Studi sulle Società del Mediterraneo, Italy Andrea Ceudech, TeMALab, Università degli Studi di Napoli Federico II, Italy Rosa Anna La Rocca, TeMALab, Università degli Studi di Napoli Federico II, Italy Enrica Papa, University of Amsterdam, Netherlands

## Journal of Land Use, Mobility and Environment

This special issue of TeMA collects the papers presented at the 8th International Conference INPUT 2014 which will take place in Naples from 4th to 6th June. The Conference focuses on one of the central topics within the urban studies debate and combines, in a new perspective, researches concerning the relationship between innovation and management of city changing.



## **CONFERENCE COMMITTEE**

Dino Borri, Polytechnic University of Bari, Italy
Arnaldo Cecchini, University of Sassari, Italy
Romano Fistola, University of Sannio, Italy
Lilli Gargiulo, University of Naples Federico II, Italy
Giuseppe B. Las Casas, University of Basilicata, Italy
Agostino Nuzzolo, University of Rome, Italy
Rocco Papa, University of Naples Federico II, Italy
Giovanni Rabino, Polytechnic University of Milan, Italy
Maurizio Tira, University of Brescia, Italy
Corrado Zoppi, University of Cagliari, Italy

## SCIENTIFIC COMMITTEE

Emanuela Abis, University of Cagliari, Italy
Nicola Bellini, Institute of Management, Scuola Superiore Sant'Anna Pisa, Italy
Mariolina Besio Dominici, University of Genoa, Italy
Ivan Blecic, University of Sassari, Italy
Dino Borri, Polytechnic University of Bari, Italy
Grazia Brunetta, Polytechnic University of Turin, Italy
Roberto Busi, University of Brescia, Italy
Domenico Camarda, Polytechnic University of Bari, Italy
Michele Campagna, University of Cagliari, Italy
Arnaldo Cecchini, University of Sassari, Italy
Donatella Cialdea, University of Molise, Italy

Valerio Cutini, University of Pisa, Italy, Italy Luciano De Bonis, University of Molise, Italy Andrea De Montis, University of Sassari, Italy

Filippo de Rossi, University of Sannio (Dean of the University of Sannio), Italy

Lidia Diappi, Polytechnic University of Milan, Italy

Isidoro Fasolino, University of Salerno, Italy

Mariano Gallo, University of Sannio, Italy

Lilli Gargiulo, University of Naples Federico II, Italy

Roberto Gerundo, University of Salerno, Italy

Paolo La Greca, University of Catania, Italy

Giuseppe B. Las Casas, University of Basilicata, Italy

Robert Laurini, University of Lyon, France

Antonio Leone, Tuscia University, Italy

Anna Loffredo, Institute of Management, Scuola Superiore Sant'Anna Pisa, Italy

Silvana Lombardo, University of Pisa, Italy

Giovanni Maciocco, University of Sassari, Italy

Giulio Maternini, University of Brescia, Italy



Francesco Domenico Moccia, University of Naples Federico II, Italy Bruno Montella, University of Naples "Federico II" (Director of DICEA), Italy Beniamino Murgante, University of Basilicata, Italy Agostino Nuzzolo, University of Rome, Italy Sylvie Occelli, IRES Turin, Italy Rocco Papa, University of Naples Federico II, Italy Maria Paradiso, University of Sannio, Italy Domenico Patassini, IUAV, Venice, Italy Michele Pezzagno, University of Brescia, Italy Fulvia Pinto, Polytechnic University of Milan, Italy Giovanni Rabino, Polytechnic University of Milan, Italy Giuseppe Roccasalva, Polytechnic University of Turin, Italy Bernardino Romano, University of L'Aquila, Italy Francesco Russo, Mediterranean University Reggio Calabria, Italy Michelangelo Russo, University of Naples Federico II, Italy Ferdinando Semboloni, University of Firenze, Italy Agata Spaziante, Polytechnic University of Turin, Italy Michela Tiboni, University of Brescia, Italy Maurizio Tira, University of Brescia, Italy Simona Tondelli, University of Bologna, Italy Umberto Villano, University of Sannio (Director of DING), Italy Ignazio Vinci, University of Palermo, Italy Corrado Zoppi, University of Cagliari, Italy

## LOCAL SCIENTIFIC COMMITTEE

Rosaria Battarra, ISSM, National Research Council, Italy Romano Fistola, DING, University of Sannio, Italy Lilli Gargiulo, DICEA, University of Naples Federico II, Italy Adriana Galderisi, DICEA, University of Naples Federico II, Italy Rosa Anna La Rocca, DICEA, University of Naples Federico II, Italy Giuseppe Mazzeo, ISSM, National Research Council, Italy Enrica Papa, University of Amsterdam, Netherlands

## LOCAL ADMINISTRATIVE TEAM

Gennaro Angiello, TeMA Lab, University of Naples Federico II, Italy Gerardo Carpentieri, TeMA Lab, University of Naples Federico II, Italy Stefano Franco, TeMA Lab, University of Naples Federico II, Italy Laura Russo, TeMA Lab, University of Naples Federico II, Italy Floriana Zucaro, TeMA Lab, University of Naples Federico II, Italy



## **EIGHTH INTERNATIONAL CONFERENCE INPUT 2014**

## SMART CITY. PLANNING FOR ENERGY, TRANSPORTATION AND SUSTAINABILITY OF THE URBAN SYSTEM

This special issue of TeMA collects the papers presented at the Eighth International Conference INPUT, 2014, titled "Smart City. Planning for energy, transportation and sustainability of the urban system" that takes place in Naples from 4 to 6 of June 2014.

INPUT (Innovation in Urban Planning and Territorial) consists of an informal group/network of academic researchers Italians and foreigners working in several areas related to urban and territorial planning. Starting from the first conference, held in Venice in 1999, INPUT has represented an opportunity to reflect on the use of Information and Communication Technologies (ICTs) as key planning support tools. The theme of the eighth conference focuses on one of the most topical debate of urban studies that combines , in a new perspective, researches concerning the relationship between innovation (technological, methodological, of process etc..) and the management of the changes of the city. The Smart City is also currently the most investigated subject by TeMA that with this number is intended to provide a broad overview of the research activities currently in place in Italy and a number of European countries. Naples, with its tradition of studies in this particular research field, represents the best place to review progress on what is being done and try to identify some structural elements of a planning approach.

Furthermore the conference has represented the ideal space of mind comparison and ideas exchanging about a number of topics like: planning support systems, models to geo-design, qualitative cognitive models and formal ontologies, smart mobility and urban transport, Visualization and spatial perception in urban planning innovative processes for urban regeneration, smart city and smart citizen, the Smart Energy Master project, urban entropy and evaluation in urban planning, etc..

The conference INPUT Naples 2014 were sent 84 papers, through a computerized procedure using the website www.input2014.it . The papers were subjected to a series of monitoring and control operations. The first fundamental phase saw the submission of the papers to reviewers. To enable a blind procedure the papers have been checked in advance, in order to eliminate any reference to the authors. The review was carried out on a form set up by the local scientific committee. The review forms received were sent to the authors who have adapted the papers, in a more or less extensive way, on the base of the received comments. At this point (third stage), the new version of the paper was subjected to control for to standardize the content to the layout required for the publication within TeMA. In parallel, the Local Scientific Committee, along with the Editorial Board of the magazine, has provided to the technical operation on the site TeMA (insertion of data for the indexing and insertion of pdf version of the papers). In the light of the time's shortness and of the high number of contributions the Local Scientific Committee decided to publish the papers by applying some simplifies compared with the normal procedures used by TeMA. Specifically:

- Each paper was equipped with cover, TeMA Editorial Advisory Board, INPUT Scientific Committee, introductory page of INPUT 2014 and summary;
- Summary and sorting of the papers are in alphabetical order, based on the surname of the first author;
- Each paper is indexed with own DOI codex which can be found in the electronic version on TeMA website (www.tema.unina.it). The codex is not present on the pdf version of the papers.



# SMART CITY PLANNING FOR ENERGY, TRANSPORTATION AND SUSTAINABILITY OF THE URBAN SYSTEM Special Issue, June 2014

## Contents

1.	The Plan in Addressing the Post Shock Conflicts 2009-2014.  A First Balance Sheet of the Reconstruction of L'Aquila Fabio Andreassi, Pierluigi Properzi	1-13
2.	Assessment on the Expansion of Basic Sanitation Infrastructure. In the Metropolitan Area of Belo Horizonte - 2000/2010 Grazielle Anjos Carvalho	15-26
3.	Temporary Dwelling of Social Housing in Turin.  New Responses to Housing Discomfort  Giulia Baù, Luisa Ingaramo	27-37
4.	Smart Communities. Social Innovation at the Service of the Smart Cities Massimiliano Bencardino, Ilaria Greco	39-51
5.	Online Citizen Reporting on Urban Maintenance: A Collection, Evaluation and Decision Support System Ivan Blečić, Dario Canu, Arnaldo Cecchini, Giuseppe Andrea Trunfio	53-63
6.	Walkability Explorer. An Evaluation and Design Support Tool for Walkability Ivan Blečić, Arnaldo Cecchini, Tanja Congiu, Giovanna Fancello, Giuseppe Andrea Trunfio	65-76
7.	Diachronic Analysis of Parking Usage: The Case Study of Brescia Riccardo Bonotti, Silvia Rossetti, Michela Tiboni, Maurizio Tira	77-85
8.	Crowdsourcing. A Citizen Participation Challenge Júnia Borges, Camila Zyngier	87-96
9.	Spatial Perception and Cognition Review.  Considering Geotechnologies as Urban Planning Strategy  Júnia Borges, Camila Zyngier, Karen Lourenço, Jonatha Santos	97-108

10.	Dilemmas in the Analysis of Technological Change. A Cognitive Approach to Understand Innovation and Change in the Water Sector  Dino Borri, Laura Grassini	109-127
11.	Learning and Sharing Technology in Informal Contexts.  A Multiagent-Based Ontological Approach  Dino Borri, Domenico Camarda, Laura Grassini, Mauro Patano	129-140
12.	Smartness and Italian Cities. A Cluster Analysis Flavio Boscacci, Ila Maltese, Ilaria Mariotti	141-152
13.	Beyond Defining the Smart City.  Meeting Top-Down and Bottom-Up Approaches in the Middle  Jonas Breuer, Nils Walravens, Pieter Ballon	153-164
14.	Resilience Through Ecological Network Grazia Brunetta, Angioletta Voghera	165-173
15.	ITS System to Manage Parking Supply: Considerations on Application to the "Ring" in the City of Brescia Susanna Bulferetti, Francesca Ferrari, Stefano Riccardi	175-186
16.	Formal Ontologies and Uncertainty. In Geographical Knowledge Matteo Caglioni, Giovanni Fusco	187-198
17.	Geodesign From Theory to Practice: In the Search for Geodesign Principles in Italian Planning Regulations Michele Campagna, Elisabetta Anna Di Cesare	199-210
18.	Geodesign from Theory to Practice: From Metaplanning to 2nd Generation of Planning Support Systems Michele Campagna	211-221
19.	The Energy Networks Landscape. Impacts on Rural Land in the Molise Region Donatella Cialdea, Alessandra Maccarone	223-234
20.	Marginality Phenomena and New Uses on the Agricultural Land.  Diachronic and Spatial Analyses of the Molise Coastal Area  Donatella Cialdea, Luigi Mastronardi	235-245
21.	Spatial Analysis of Urban Squares. 'Siccome Umbellico al corpo dell'uomo' Valerio Cutini	247-258

22.	Co-Creative, Re-Generative Smart Cities. Smart Cities and Planning in a Living Lab Perspective 2 Luciano De Bonis, Grazia Concilio, Eugenio Leanza, Jesse Marsh, Ferdinando Trapani	259-270
23.	The Model of Voronoi's Polygons and Density: Diagnosis of Spatial Distribution of Education Services of EJA in Divinópolis, Minas Gerais, Brazil Diogo De Castro Guadalupe, Ana Clara Mourão Moura	271-283
24.	Rural Architectural Intensification: A Multidisciplinar Planning Tool Roberto De Lotto, Tiziano Cattaneo, Cecilia Morelli Di Popolo, Sara Morettini, Susanna Sturla, Elisabetta Venco	285-295
25.	Landscape Planning and Ecological Networks.  Part A. A Rural System in Nuoro, Sardinia  Andrea De Montis, Maria Antonietta Bardi, Amedeo Ganciu, Antonio Ledda, Simone Caschili, Maurizio Mulas, Leonarda Dessena, Giuseppe Modica, Luigi Laudari, Carmelo Riccardo Fichera	297-307
26.	Landscape Planning and Ecological Networks.  Part B. A Rural System in Nuoro, Sardinia  Andrea De Montis, Maria Antonietta Bardi, Amedeo Ganciu, Antonio Ledda, Simone Caschili, Maurizio Mulas, Leonarda Dessena, Giuseppe Modica, Luigi Laudari, Carmelo Riccardo Fichera	309-320
27.	Sea Guidelines. A Comparative Analysis: First Outcomes Andrea De Montis, Antonio Ledda, Simone Caschili, Amedeo Ganciu, Mario Barra, Gianluca Cocco, Agnese Marcus	321-330
28.	Energy And Environment in Urban Regeneration.  Studies for a Method of Analysis of Urban Periphery Paolo De Pascali, Valentina Alberti, Daniela De Ioris, Michele Reginaldi	331-339
29.	Achieving Smart Energy Planning Objectives. The Approach of the Transform Project llaria Delponte	341-351
30.	From a Smart City to a Smart Up-Country. The New City-Territory of L'Aquila Donato Di Ludovico, Pierluigi Properzi, Fabio Graziosi	353-364
31.	Geovisualization Tool on Urban Quality. Interactive Tool for Urban Planning Enrico Eynard, Marco Santangelo, Matteo Tabasso	365-375

32.	Visual Impact in the Urban Environment. The Case of Out-of-Scale Buildings Enrico Fabrizio, Gabriele Garnero	377-388
33.	Smart Dialogue for Smart Citizens: Assertive Approaches for Strategic Planning Isidoro Fasolino, Maria Veronica Izzo	389-401
34.	Digital Social Networks and Urban Spaces Pablo Vieira Florentino, Maria Célia Furtado Rocha, Gilberto Corso Pereira	403-415
35.	Social Media Geographic Information in Tourism Planning Roberta Floris, Michele Campagna	417-430
36.	Re-Use/Re-Cycle Territories: A Retroactive Conceptualisation for East Naples Enrico Formato, Michelangelo Russo	431-440
37.	<b>Urban Land Uses and Smart Mobility</b> Mauro Francini, Annunziata Palermo, Maria Francesca Viapiana	441-452
38.	The Design of Signalised Intersections at Area Level.  Models and Methods  Mariano Gallo, Giuseppina De Luca, Luca D'acierno	453-464
39.	Piano dei Servizi. Proposal for Contents and Guidelines Roberto Gerundo, Gabriella Graziuso	465-476
40.	Social Housing in Urban Regeneration. Regeneration Heritage Existing Building: Methods and Strategies Maria Antonia Giannino, Ferdinando Orabona	477-486
41.	Using GIS to Record and Analyse Historical Urban Areas Maria Giannopoulou, Athanasios P. Vavatsikos, Konstantinos Lykostratis, Anastasia Roukouni	487-497
42.	Network Screening for Smarter Road Sites: A Regional Case Attila Grieco, Chiara Montaldo, Sylvie Occelli, Silvia Tarditi	499-509
43.	Li-Fi for a Digital Urban Infrastructure: A Novel Technology for the Smart City Corrado lannucci, Fabrizio Pini	511-522
44.	Open Spaces and Urban Ecosystem Services. Cooling Effect towards Urban Planning in South American Cities Luis Inostroza	523-534



<b>45. From RLP to SLP: Two Different Approaches to Landscape Planning</b> Federica Isola, Cheti Pira	535-543
46. Revitalization and its Impact on Public.  Space Organization A Case Study of Manchester in UK,  Lyon in France and Łódź in Poland  Jarosław Kazimierczak	545-556
47. Geodesign for Urban Ecosystem Services Daniele La Rosa	557-565
48. An Ontology of Implementation Plans of Historic Centers: A Case Study Concerning Sardinia, Italy Sabrina Lai, Corrado Zoppi	567-579
49. Open Data for Territorial Specialization Assessment.  Territorial Specialization in Attracting Local Development Funds: an Assessment. Procedure Based on Open Data and Open Tools Giuseppe Las Casas, Silvana Lombardo, Beniamino Murgante, Piergiuseppe Pontrandolfi, Francesco Scorza	581-595
50. Sustainability And Planning. Thinking and Acting According to Thermodinamics Laws Antonio Leone, Federica Gobattoni, Raffaele Pelorosso	597-606
51. Strategic Planning of Municipal Historic Centers. A Case Study Concerning Sardinia, Italy Federica Leone, Corrado Zoppi	607-619
52. A GIS Approach to Supporting Nightlife Impact Management: The Case of Milan Giorgio Limonta	621-632
53. Dealing with Resilience Conceptualisation. Formal Ontologies as a Tofor Implementation of Intelligent Geographic Information Systems Giampiero Lombardini	ool 633-644
54. Social Media Geographic Information: Recent Findings and Opportunities for Smart Spatial Planning Pierangelo Massa, Michele Campagna	645-658
55. Zero Emission Mobility Systems in Cities. Inductive Recharge System Planning in Urban Areas Giulio Maternini, Stefano Riccardi, Margherita Cadei	659-669

56.	Urban Labelling: Resilience and Vulnerability as Key Concepts for a Sustainable Planning Giuseppe Mazzeo	671-682
57.	Defining Smart City. A Conceptual Framework Based on Keyword Analysis Farnaz Mosannenzadeh, Daniele Vettorato	683-694
58.	Parametric Modeling of Urban Landscape: Decoding the Brasilia of Lucio Costa from Modernism to Present Days Ana Clara Moura, Suellen Ribeiro, Isadora Correa, Bruno Braga	695-708
59.	Smart Mediterranean Logics. Old-New Dimensions and Transformations of Territories and Cites-Ports in Mediterranean Emanuela Nan	709-718
60.	Mapping Smart Regions. An Exploratory Approach Sylvie Occelli, Alessandro Sciullo	719-728
61.	Planning Un-Sustainable Development of Mezzogiorno.  Methods and Strategies for Planning Human Sustainable Development Ferdinando Orabona, Maria Antonia Giannino	729-736
62.	The Factors Influencing Transport Energy Consumption in Urban Areas: a Review Rocco Papa, Carmela Gargiulo, Gennaro Angiello	737-747
63.	Integrated Urban System and Energy Consumption Model: Residential Buildings Rocco Papa, Carmela Gargiulo, Gerardo Carpentieri	749-758
64.	Integrated Urban System and Energy Consumption Model: Public and Singular Buildings Rocco Papa, Carmela Gargiulo, Mario Cristiano	759-770
65.	Urban Smartness Vs Urban Competitiveness: A Comparison of Italian Cities Rankings Rocco Papa, Carmela Gargiulo, Stefano Franco, Laura Russo	771-782
66.	Urban Systems and Energy Consumptions: A Critical Approach Rocco Papa, Carmela Gargiulo, Floriana Zucaro	783-792
67.	Climate Change and Energy Sustainability. Which Innovations in European Strategies and Plans Rocco Papa, Carmela Gargiulo, Floriana Zucaro	793-804



68.	Bio-Energy Connectivity And Ecosystem Services.  An Assessment by Pandora 3.0 Model for Land Use Decision Making Raffaele Pelorosso, Federica Gobattoni, Francesco Geri, Roberto Monaco, Antonio Leone	805-816
69.	Entropy and the City. GHG Emissions Inventory: a Common Baseline for the Design of Urban and Industrial Ecologies Michele Pezzagno, Marco Rosini	817-828
70.	<b>Urban Planning and Climate Change: Adaptation and Mitigation Strategies</b> Fulvia Pinto	829-840
71.	Urban Gaming Simulation for Enhancing Disaster Resilience. A Social Learning Tool for Modern Disaster Risk Management Sarunwit Promsaka Na Sakonnakron, Pongpisit Huyakorn, Paola Rizzi	841-851
72.	Visualisation as a Model. Overview on Communication Techniques in Transport and Urban Planning Giovanni Rabino, Elena Masala	853-862
73.	Ontologies and Methods of Qualitative Research in Urban Planning Giovanni Rabino	863-869
74.	City/Sea Searching for a New Connection. Regeneration Proposal for Naples Waterfront Like an Harbourscape: Comparing Three Case Studies Michelangelo Russo, Enrico Formato	871-882
75.	Sensitivity Assessment. Localization of Road Transport Infrastructures in the Province of Lucca Luisa Santini, Serena Pecori	883-895
76.	Creating Smart Urban Landscapes.  A Multimedia Platform for Placemaking  Marichela Sepe	897-907
77.	Virtual Power Plant. Environmental Technology Management Tools of The Settlement Processes  Maurizio Sibilla	909-920
78.	Ecosystem Services and Border Regions.  Case Study from Czech – Polish Borderland  Marcin Spyra	921-932
79.	The Creative Side of the Reflective Planner. Updating the Schön's Findings Maria Rosaria Stufano Melone, Giovanni Rabino	933-940



80.	Achieving People Friendly Accessibility.  Key Concepts and a Case Study Overview  Michela Tiboni, Silvia Rossetti	941-951
81.	Planning Pharmacies: An Operational Method to Find the Best Location Simona Tondelli, Stefano Fatone	953-963
82.	Transportation Infrastructure Impacts Evaluation: The Case of Egnatia Motorway in Greece Athanasios P. Vavatsikos, Maria Giannopoulou	965-975
83.	Designing Mobility in a City in Transition. Challenges from the Case of Palermo Ignazio Vinci, Salvatore Di Dio	977-988
84.	Considerations on the Use of Visual Tools in Planning Processes: A Brazilian Experience Camila Zyngier, Stefano Pensa, Elena Masala	989-998



Journal of Land Use, Mobility and Environment

TeMA INPUT 2014 Print ISSN 1970-9889, e- ISSN 1970-9870


DOI available on the online version

Licensed under the Creative Commons Attribution Non Commercial License 3.0 www.tema.unina.it

## SPECIAL ISSUE

Eighth International Conference INPUT Smart City - Planning for Energy, Transportation and Sustainability of the Urban System

Naples, 4-6 June 2014



## RURAL ARCHITECTURAL INTENSIFICATION

A MULTIDISCIPLINAR PLANNING TOOL

ROBERTO DE LOTTO<sup>a</sup>, TIZIANO CATTANEO<sup>b</sup>, CECILIA MORELLI DI POPOLO<sup>c</sup>,

SARA MORETTINI<sup>d</sup>, SUSANNA STURLA<sup>e</sup>, ELISABETTA VENCO<sup>f</sup>

<sup>a</sup> Department of Civil engineering and Architecture, University of Pavia e-mail: roberto.delotto@unipv.it URL: www.unipv.it/rdelotto b Department of Civil engineering and Architecture, University of Pavia e-mail: tiziano.cattaneo@unipv.it URL: www.raintensification.com

c,d,e,f Department of Civil engineering and Architecture, University of Pavia e-mail: uplab@unipv.it

URL: http://uplab1.wix.com/uplab

## **ABSTRACT**

When approaching a composite territorial problem that involves different scales and disciplines, it is necessary to establish a precise logical framework. Every planning or design activity is an iterative process applied to a complex system; not linear relations among the entities that compose the system are numerous and it is problematic to spell out them.

Authors developed a framework that has a hybrid structure in which different classical tool such as Spatial Decision Support Systems, Knowledge Discovery and Data Mining (KDD), and Expert Systems (ES) converge.

The method is not completely automatic and there is a continuous interaction between user and system.

The main aim of the entire research group who participated to a national research (PRIN 2009) was to define an informed methodology for decision makers, stakeholders and public bureaus who have to (or want to) face the problem of improving and intensifying insediative activities in minor centers located in rural-urban context.

In particular authors defined Rural Architectural Intensification (RAI) as a way to improve territorial features throughout a serie of interventions in small settlements and buildings.

The explanation of the relations among different disciplines, different scales and different related methodologies is the key point of the paper.

After an introduction and the description of RAI, authors introduce the main methodological structure; then each passage is detailed and specified considering the elements involved and the technical operations.

## **KEYWORDS**

Rural Architectural Intensification; Multidisciplinar approach; planning tool; methodology explanation.

## 1 INTRODUCTION

The paper describes methodology and results of a branch of a PRIN 2009 research (relevant research at Italian national level) aimed to define theoretical and practical solutions for rurban context. Authors expose a Spatial Decision Support System with a specific application to Rural Architectural Intensification (RAI).

The whole process involves different scales (at least: territorial and architectural) and different disciplinary fields such as: regional planning, landscape and environmental planning, architecture, social sciences, economy (Blaschke 2006).

Within this methodological process many basic concepts of Smart Growth are taken into account. They are: Land Preservation; Preventing urban sprawl; Development Best Practices; Preservation Development; Mix land uses; Take advantage of compact building design; Create a range of housing opportunities and choices; Preserve open space, farmland, natural beauty, and critical environmental areas; Make development decisions predictable, fair, and cost effective; Encourage community and stakeholder collaboration in development decisions.

The entire research bases on a general procedure (quite similar to classical planning ones) in which the main aim is RAI. Applications depend on possible specific aims that put into effect this principal objective. For each of these two main phases themes, techniques and tools are defined.

## 2 RURAL ARCHITECTURAL INTENSIFICATION

Rural Architectural Intensification (http://www.raintensification.com/#!home-english/ceab) has been defined by the local research unit of the University of Pavia (coordinated by Prof. Tiziano Cattaneo) inside a general framework (coordinated by University of Ancona) "Architecture as Heritage: innovative instruments for the tutelage and the improvement of the local border systems". Authors from University of Pavia participated with the research theme: "Regeneration and renewal of rural landscape. Building strategies in the surroundings of new urban centers" (Frampton 1991; Carboz 1998; Thompson, Sorving 2000; Jongam 2002).

Rural Architectural Intensification is an innovative design action for architecture and urban design. This operative action is applicable for regenerate and transforms the contemporary city-landscape into uses that are suitable for contemporary ways of living through the construction of a new paradigm that will shape an architectural and urban project committed to sustainability. Rural Architectural Intensification has three keywords: Rural as environment with richness of history, values, memory and high quality; Architecture as a process and construction product, which can create social, cultural, economic and technological innovation; Intensification as a strategy to create sustainable density of activities and spaces for people in which the natural environment and the rural-urban environment coexist harmoniously.

This issue aims to the regeneration of the rural landscape as cultural heritage (Van der Vaart, 2005; Spaziante, Murano 2009; Fuentes 2013). The crisis in rural areas is essentially a European problem: depopulation and ageing of the population, abandonment and decay of small town centers, difficulty in keeping existing businesses and/or in launching new start-ups, intensive agricultural practices to the detriment of biodiversity, pollution, a lack of infrastructures and services for tourism, as well as a shortage of job opportunities for the population, etc.

Enhancing rural architecture, small towns, farmsteads and ancient relics is one of the main components for the regeneration of the countryside. It is a strategy with a positive outcome, even only if it has been supported simultaneously by the possibility of creating more business (also working from this architectural heritage), but which nevertheless is planned taking into account the improvement of the perceived aesthetic structure of the countryside.

The main methodological approach here presented, previously defined as a Decision Support System, is a hybrid solution among Spatial Decision Support System (SDSS), Knowledge Discovery and Data Mining (KDD) e Expert System (ES) (Densham 1991; Wang, Feng 1992; Fayyad, Piatetsky-Shapiro, Smyth 1996; Keenan 2003).

## 3 MAIN PROCEDURE AND TERRITORIAL APPLICATION

The following flow diagram (Fig. 1) represents the entire planning method. Authors consider it is essential to specify the sequence of the phases that characterize the whole process because it combines various approaches that can be referred to the different scales and disciplines involved.

The aims are defined by decision makers, stakeholders, public bureaus, developers or private associations and the procedure is addressed to planners and to professional figures that may ease the decision process.

The process starts with the identification of a "main aim", that is the final goal of the whole planning.

The process starts with the identification of a "main aim", that is the final goal of the whole planning procedure; in this case it is RAI.

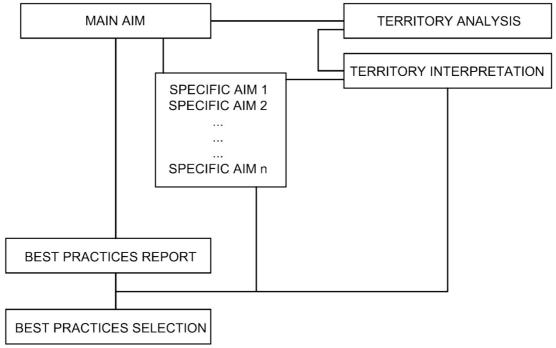


Fig. 1 Logical framework

Considering that RAI application depends on the characteristics of the territory in which it should work, once the main aim is defined, planners analyze the territory starting from available net information (such as Regional and local webgis, DUSAF, CORINE, etc.).

A Best Practices Report was built during the RAI research and it is a basic thematic reference in which many experiences from all over the world are classified and assessed depending on specific criteria.

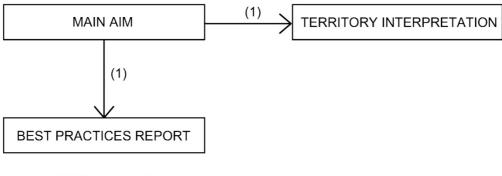
Considering the characteristics of the analyzed territory, decision makers and stakeholders define specific aims; these are in example: concentration of new commercial activities in existing small centers, creation of a system of mixed use small centers, creation of a decentralized hotel, definition of territorial facilities, distribution of residential settlements in existing underused buildings, renewal of existing rural settlements, etc.

Obviously, territorial interpretation depends on certain specific aims: in fact different spatial or economic factors may have particular relevance for each precise objective. At the same time the entire Best Practice database can be consulted and appropriate examples may be selected.

Lastly a compatibility assessment among the territorial interpretation and the selected case studies carries to possible scenarios that decision makers and stakeholders should consider.

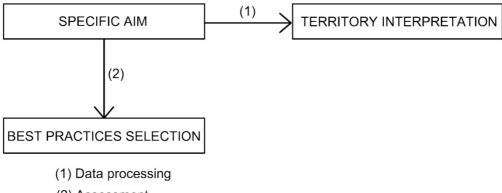
In the following schemes, two phases are singularly analyzed.

The first phase consists on the Territorial Analysis and on the creation of the Best Practices Report (Fig. 2a and 2b).



(1) Data collection

Fig. 2 a First Phase



(2) Assessment

Fig. 2 b First phase

In this phase two actions are developed simultaneously: one is driven mainly by planners (Territorial Analysis) and the other mainly by architects (Best Practices Report). Different scales and disciplines are involved and they may work separately.

Territorial Analysis starts with the creation of a wide GIS-based database about all available information that may be useful for a comprehensive description of the territory under investigation (*Cano, Garzón, Sánchez-Soto 2013*). Together with all environmental and landscape information, in this database a particular attention must be paid to existing and underused architectural assets. In fact they represent the starting point for RAI strategies.

In RAI application a specific best practices database already exists: http://www.raintensification.com/#!case-report/c1zi1. It reports carried out and successful projects related to urban, rural and fringe contexts from all over the world.

In the Best Practice Report built for the main aim RAI, each project is catalogued by four parameters:

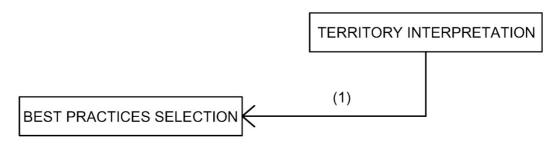
- a. development of local business capability;
- b. development of cultural and tourist activities;
- c. environment preserving;
- d. facilities for population.

## With more details:

- a. development of local business capability: business and tourism, diversification into non-agricultural activities, diversification and innovation in agriculture, cultivate the landscape, cooperation and short chain, growth of the bio-economy, business and infrastructure;
- development of cultural and tourist activities: tourism and architectural heritage, tourism and environment, small-scale tourism services, countryside vs sea and mountain, tourism and water, tourism and infrastructure, tourism in less-favorable areas;
- c. environment preserving: environment and biodiversity protection , environment as heritage, environment and water, soil and environment, environment and animals, environmentally sustainable operations, limit consumption of the environment, bioenergy, environmental reservoirs, environment and urban space, environment and infrastructure, environment and waste, environmental risk, environment in disadvantaged areas, diversified environmental redevelopment;
- d. facilities for population: population and employment: tourism, population and employment: diversification of agricultural activities, essential services to the population, country-city, population: energy saving, young population, population: infrastructure, cooperation in development, safe population, population and environment.

The characteristics of the specific aim (that decision makers or stakeholders select) guide the data processing that aims to acquire knowledge from the information layers.

At the same time, basing on the thematisms of each example that compose the Best Practices Report, decision makers or professionals circumscribe a coherent selection with the specific aims.



## (1) Assessment and compatibility check

Fig. 3 Second phase

In the second phase (Fig. 3) the output of the Territorial Interpretation defines the boundaries wherein selected case studies have to stay. This assessment among the multiple possible solutions is a compatibility check between the opportunities and limits of the territorial context and the specific goals that each example is able to reach (goals that depend on the specific aim).

In the following scheme (Fig. 4) logical connectors link all the issues and elements involved in the two phases.

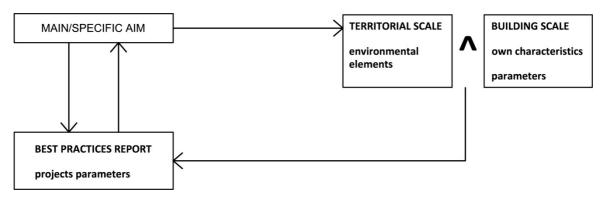


Fig. 4 Involved issues and elements

### where:

- Environmental elements are: rows, plantings, hydro-net, land use, REN-regional ecological network, urbanized areas, infrastructures, restrictions;
- Own characteristic are: areas, year of building, state of preservation, state of use, function, restrictions;
- Parameters and projects parameters (a, b, c, d).

With reference to Fig. 4, Fig. 5 illustrates the techniques exploited in each passage.

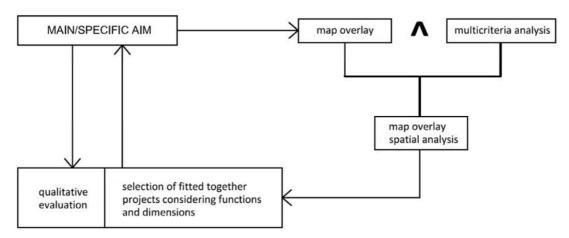


Fig. 5 Exploited techniques

Inside Territorial Scale box the technical operation is basically a map overlay; in Building Scale box the operations are based on a multicriteria analysis that uses the previous four criteria (*Voogd 1983*). In turn the crossroad of the two sets is assessed by map overlay and spatial analysis (*Murgante, Borruso, Lapucci 2009; Murgante, Danese 2011*): in this way the territorial interpretation guided by the specific aim is complete. The qualitative evaluation is described in the next chapter. Once the territory is appropriately read, it is possible to choose the selected case study that fit with the territorial characteristics. In Tab. 1 there is a synthesis of the main considered elements and used techniques.

	TERRITORIAL SCALE	BUILDING SCALE
Data source and tools	Gis and cartography	Gis and cartography, hyperlink,
		bibliography, automatic survey
Data processing	Map overlay	Multicriteria evaluation
Elements	Water, soil and urban settlements	Cascine: rural settlements

Tab.1 Synthesis of considered main elements and techniques

Fig. 6 reports an example (from ESRI ArcGIS) of an attribute table that contains all the information connected to a single rural settlement (specifically a so called "cascina").

In addition to the physical parameters obtained by simple spatial interrogations, there is an evaluation of the previous four parameters (a, b, c, d) and the weights (a-Wn, b-Wn, c-Wn, d-Wn) assigned by planners or decision makers considering the specific aim.

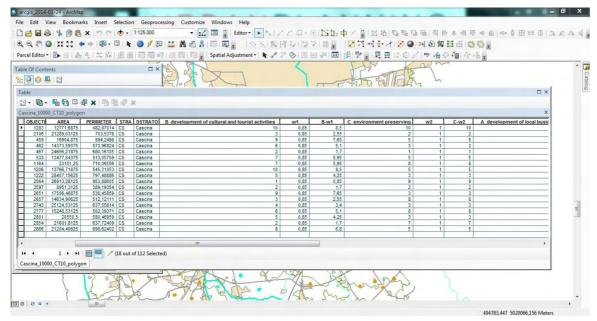


Fig. 6 A single rural settlement attributes table (software: ESRI ArcGIS)

## 4 QUANTITATIVE AND QUALITATIVE ASSESSMENT

It is necessary to specify in which way each project of the Best Practices Report can be assessed in a qualitative and in a quantitative way.

Following what previously mentioned, there are four main criteria that guided the cataloguing procedure. For each specific aim, criteria assume different relevance (or, in other words, each project may have marked performances for certain criteria).

In Fig. 7 there is an example of a qualitative assessment of a certain project. Each criteria is divided in subcriteria that the project may satisfy or not.



 $Fig.\ 7\ Example\ of\ qualitative\ assessment$ 

In a quantitative assessment the cited relevance can be synthesized with a weight. The weights are assigned by decision makers, or experts such as planners and architects or also common people if the specific aim demands social involvement. A pairwise comparison is a diffuse methodology that is applied also in this case (Fig. 8).

	Specific Aim				
	Local business	Culture + Tourism	Environment	Population	
Local business					
Culture + Tourism					
Environment					
Population					

Evaluation	ř.
Local business	X
Culture + Tourism	У
Environment	Z
Population	t

Fig. 8 Example of quantitative assessment

In the compatibility check phase (the final phase of the entire procedure) decision maker compares real information about the minimum built units such as small rural settlements or "cascine" (described using the same parameters a,b,c,d) with the result derived from the qualitative or quantitative assessment of the case report.

Decision maker will select the projects that have performances similar to the studied minimum units. Qualitative assessment could be transformed into a quantitative one throughout:

- A weighted sum of elements considering how many sub-criteria are satisfied. In Fig. 7 example "Local business" is 1 on 7, "Cultural + Tourism" is 1 on 7, "Environment" is 3 on 15 and "Population" is 1 on 7. These values may become fractions. Once a weight is associated to each parameter decision maker obtains a numerical value (Wa x 1/7 + Wb x 1/7 + Wc x 3/15 + Wd x 1/7). The value itself is not meaningful but it is useful to build a ranking among the selected case studies;
- The well known "Fuzzy logic" (*Terai, Asano, Sugeno 1992; Borri, Concilio, Conte 1998*) can be used to transform such qualitative evaluations (in fact, even if it is possible to define how many sub-criteria a project satisfies, this decision is always highly subjective). With Fuzzy Logic it is also possible to synthesized more complex evaluations derived from non expert judgments. Moreover Fuzzy is also useful in the final phase of compatibility check because the compatibility has often wide ranges of doubts and shades.

## 4 CONCLUSIONS

The research aimed to focus on methodological aspects that regard (and come from) different disciplines. Multidisciplinary is a keyword in recent times but it is not easy to define procedures that can put together quantitative and qualitative, and subjective and objective evaluations into a unique decision process.

The methodology is sufficiently general to be applied to very different contexts and some real applications are needed to test it.

Authors implemented quite all the passages in an automatic tool but some passages need a deeper review. In example, a semantic indexation of the case study could furnish a more clear (and fast, once well tested) evaluation of the multitude of projects that may respond with more or less coherence to specific needs.

The complete computerization of the process is the main aim that authors would like to reach but the resulting system will always be a DSS in which decision maker interact in all the steps and can control each weight basing on specific aim or personal considerations.

The last passage that still must be faced is the GUI. The interface depends on the typology of users that the system is addressed to and at the moment no specific profile has been defined. Surely authors will start with expert users.

### REFERENCES

AA.VV. (2009), I centri minori: recupero e valorizzazione: atti della XV conferenza internazionale Vivere e camminare in città 2008, EGAF Edizioni, Forlì.

AA.VV. (1998), Il paesaggio lombardo. Identità, conservazione e sviluppo, (ed. by) Benetti D., Langé S., Cooperativa Editoriale Quaderni Valtellinesi, Sondrio.

Anderberg M.R. (1973), Cluster Analysis for applications, Academic Press, INC., New York.

Blaschke T. (2006), "The role of the spatial dimension within the framework of sustainable landscape and natural capital" In: *Landscape and Urban Planning*, Volume 75, Issue 3-4, 198-226.

Borri D., Concilio G., Conte E. (1998), A fuzzy approach for modelling knowledge in environmental system evaluation, Comp. Environm. and Urban System, vol. 22, n. 3, 299-313.

Camiz S. (2004), Analisi esplorative di dati multidimensionali, tutorial per corso universitario presso Università di Roma "La Sapienza".

Cano M., Garzon E., Sanchez-Soto P.J. (2013), "Historic preservation, GIS, & rural development: the case study of Almeria province, Spain" In: *Applied Geography*, n. 42, 34-47.

Carboz A. (1998), Ordine sparso. Saggi sull'arte, il metodo, la città e il territorio, (ed. by) P. Viganò, Franco Angeli, Milano

Densham, P.J. (1991), "Spatial Decision Support Systems" In: McGuire, D.J., Goodchild, M.S., Rhind, D.W. (eds.) *Geographical Information Systems: principle and application*, Longman, England.

Fayyad U., Piatetsky-Shapiro G., Smyth P. (1996), "From Data Mining to Knowledge Discovery: An Overview" In: Fayyad U., Piatetsky-Shapiro G., Smyth P., Uthurusamy R. (eds.) *Advances in Knowledge Discovery and Data Mining*, AAAI Press/The MIT Press.

Frampton K. (1991), "In search of the Modern Landscape" In: *AA.VV., Denatured visions. Landscape and culture in the Twentieth century*, Published by The Museum of Modern Art, New York.

Fuentes, J.M. (2013), "Methodological bases for documenting and reusing vernacular farm architecture" In: *Journal of Cultural Heritage*, Volume 11, Issue 1, 119-129.

Getis A., Ord J.K. (1992), "The analysis of spatial association by use of distance statistics" In: *Geo-graphical analysis*, Volume 24, Issue 3, 189-206.

Jambu M., Lebeaux M.O. (1983), Cluster Analysis and data analysis, North Holland Publishing Company, Amsterdam.

Jongam R.H.G. (2002), Landscape Planning for Biological Diversity in Europe, (Eds.) Routledge, Oxford UK.

Keenan, P. B. (2003), "Spatial Decision Support Systems" In: Mora M., Forgionne G., and J. N. D. Gupta J.N.D. (Eds.) Decision Making Support Systems: Achievements and challenges for the New Decade Idea Group, 28-39.

Malczewski J. (1999), GIS and Multicriteria Decision Analysis, John Wiley & Sons Inc., New York.

Multiplicity.lab, Centro Studi PIM, Comune di Milano (2009), Le cascine di Milano verso ed oltre Expo 2015; un sistema di luoghi dedicati all'agricolture, all'alimentazione, all'abitare e alla cura.

Murgante B., Borruso G., Lapucci A. (2009), "Geocomputation and urban planning" In: Murgante, B., Borruso, G., Lapucci, A.(Eds.), *Geocomputation and Urban Planning Studies in Computational Intelligence*, vol.176. Springer-Verlag, Berlin, 1-18.

Murgante B., Danese M. (2011), "Urban versus Rural: the decrease of agricultural areas and the development of urban zones analyzed with spatial statistics" In *Special Issue on Environmental and agricultural data processing for water and territory management,* International Journal of Agricultural and Environmental Information Systems (IJAEIS), Volume 2, Issue 2, 16-28.

Murgante B., Danese M., Las Casas G. (2012), Analyzing Neighbourhoods Suitable for Urban Renewal Programs with Autocorrelation Techniques, Advances in Spatial Planning, (Eds.) Dr Jaroslav Burian InTech.

Seddon G. (1986), "Landscape planning: a conceptual perspective" In: Landscape and Urban Planning, Volume 13, 335-347

Spaziante A., Murano, C. (2009), "Rural development programs and strategic environmental assessment: towards a sustainable rural territory" In: *International Journal of Agricultural Resources, Governance and Ecology*, Volume 8, Issue 2, 205-223.

Terano T., Asai K., Sugeno M. (1992), Fuzzy system theory and its applications, Academic Press, San Diego, California.

Thompson W.J., Sorving K. (2000), Sustainable landscape construction, Island Press, Washington DC.

Spath H. (1980), Cluster Analysis Algorithms for data reduction and classification of objects, Ellis Horwood Limited, Chichester UK.

Van der Vaart J.H.P. (2005), "Towards a new rural landscape: consequences of non-agricultural re-use of redundant farm buildings in Friesland" In *Landscape and Urban Planning*, n.70, Issue 1, 143-152.

Voogd H. (1983), Multicriteria evaluation for urban and regional planning, Pion, London.

Wang Z.J., Feng S. (1992) Expert system – based decision support system, workshop on Suppurt Systems for Decision and Negotiation Processes.

## **IMAGES SOURCES**

Fig. 7: http://www.raintensification.com/#!home-english/ceab

## AUTHORS' PROFILE

Roberto De Lotto

Associate Professor in Urban Planning, DICAR/Department of Civil Engineering and Architecture, University of Pavia.

Tiziano Cattaneo

Assistant Professor in Architectural Composition, DICAR/Department of Civil Engineering and Architecture, University of Pavia

Cecilia Morelli di Popolo

PhD student in Building Engineering/Architecture XXVI cycle, DICAR/Department of Civil Engineering and Architecture, University of Pavia.

Elisabetta Maria Venco

PhD student in Building Engineering/Architecture XXIX cycle, DICAR/Department of Civil Engineering and Architecture, University of Pavia.

## Sara Morettini

Scholarship holder in Urban Planning, UPLab (Urban Planning Laboratory), DICAR/Department of Civil Engineering and Architecture.

## Susanna Sturla

Scholarship holder in Urban Planning, UPLab (Urban Planning Laboratory), DICAR/Department of Civil Engineering and Architecture.