TeMA

Journal of Land Use, Mobility and Environment

This special issue collects a selection of peer-review papers presented at the 8th International Conference INPUT 2014 titled "Smart City: planning for energy, transportation and sustainability of urban systems", held on 4-6 June in Naples, Italy. The issue includes recent developments on the theme of relationship between innovation and city management and planning.

Tema is the Journal of Land use, Mobility and Environment and offers papers with a unified approach to planning and mobility. TeMA Journal has also received the Sparc Europe Seal of Open Access Journals released by Scholarly Publishing and Academic Resources Coalition (SPARC Europe) and the Directory of Open Access Journals (DOAJ).

100148 20148

Smart City

planning for energy, transportation and sustainability of the urban system



SMART CITY PLANNING FOR ENERGY, TRANSPORTATION AND SUSTAINABILITY OF THE URBAN SYSTEM Special Issue, June 2014

Published by
Laboratory of Land Use Mobility and Environment
DICEA - Department of Civil, Architectural and Environmental Engineering
University of Naples "Federico II"

TeMA is realised by CAB - Center for Libraries at "Federico II" University of Naples using Open Journal System

Editor-in-chief: Rocco Papa print ISSN 1970-9889 | on line ISSN 1970-9870 Lycence: Cancelleria del Tribunale di Napoli, n° 6 of 29/01/2008

Editorial correspondence
Laboratory of Land Use Mobility and Environment
DICEA - Department of Civil, Architectural and Environmental Engineering
University of Naples "Federico II"
Piazzale Tecchio, 80
80125 Naples
web: www.tema.unina.it

e-mail: redazione.tema@unina.it



TeMA. Journal of Land Use, Mobility and Environment offers researches, applications and contributions with a unified approach to planning and mobility and publishes original inter-disciplinary papers on the interaction of transport, land use and environment. Domains include engineering, planning, modeling, behavior, economics, geography, regional science, sociology, architecture and design, network science, and complex systems.

The Italian National Agency for the Evaluation of Universities and Research Institutes (ANVUR) classified TeMA as scientific journals in the Areas 08. TeMA has also received the Sparc Europe Seal for Open Access Journals released by Scholarly Publishing and Academic Resources Coalition (SPARC Europe) and the Directory of Open Access Journals (DOAJ). TeMA is published under a Creative Commons Attribution 3.0 License and is blind peer reviewed at least by two referees selected among high-profile scientists by their competences. TeMA has been published since 2007 and is indexed in the main bibliographical databases and it is present in the catalogues of hundreds of academic and research libraries worldwide.

EDITOR- IN-CHIEF

Rocco Papa, Università degli Studi di Napoli Federico II, Italy

EDITORIAL ADVISORY BOARD

Luca Bertolini, Universiteit van Amsterdam, Netherlands
Virgilio Bettini, Università Iuav di Venezia, Italy
Dino Borri, Politecnico di Bari, Italy
Enrique Calderon, Universidad Politécnica de Madrid, Spain
Roberto Camagni, Politecnico di Milano, Italy
Robert Leonardi, London School of Economics and Political Science, United Kingdom
Raffaella Nanetti, College of Urban Planning and Public Affairs, United States
Agostino Nuzzolo, Università degli Studi di Roma Tor Vergata, Italy
Rocco Papa, Università degli Studi di Napoli Federico II, Italy

EDITORS

Agostino Nuzzolo, Università degli Studi di Roma Tor Vergata, Italy Enrique Calderon, Universidad Politécnica de Madrid, Spain Luca Bertolini, Universiteit van Amsterdam, Netherlands Romano Fistola, Dept. of Engineering - University of Sannio - Italy, Italy Adriana Galderisi, Università degli Studi di Napoli Federico II, Italy Carmela Gargiulo, Università degli Studi di Napoli Federico II, Italy Giuseppe Mazzeo, CNR - Istituto per gli Studi sulle Società del Mediterraneo, Italy

EDITORIAL SECRETARY

Rosaria Battarra, CNR - Istituto per gli Studi sulle Società del Mediterraneo, Italy Andrea Ceudech, TeMALab, Università degli Studi di Napoli Federico II, Italy Rosa Anna La Rocca, TeMALab, Università degli Studi di Napoli Federico II, Italy Enrica Papa, University of Amsterdam, Netherlands

This special issue of TeMA collects the papers presented at the 8th International Conference INPUT 2014 which will take place in Naples from 4th to 6th June. The Conference focuses on one of the central topics within the urban studies debate and combines, in a new perspective, researches concerning the relationship between innovation and management of city changing.



CONFERENCE COMMITTEE

Dino Borri, Polytechnic University of Bari, Italy
Arnaldo Cecchini, University of Sassari, Italy
Romano Fistola, University of Sannio, Italy
Lilli Gargiulo, University of Naples Federico II, Italy
Giuseppe B. Las Casas, University of Basilicata, Italy
Agostino Nuzzolo, University of Rome, Italy
Rocco Papa, University of Naples Federico II, Italy
Giovanni Rabino, Polytechnic University of Milan, Italy
Maurizio Tira, University of Brescia, Italy
Corrado Zoppi, University of Cagliari, Italy

SCIENTIFIC COMMITTEE

Emanuela Abis, University of Cagliari, Italy Nicola Bellini, Institute of Management, Scuola Superiore Sant'Anna Pisa, Italy Mariolina Besio Dominici, University of Genoa, Italy Ivan Blecic, University of Sassari, Italy Dino Borri, Polytechnic University of Bari, Italy Grazia Brunetta, Polytechnic University of Turin, Italy Roberto Busi, University of Brescia, Italy Domenico Camarda, Polytechnic University of Bari, Italy Michele Campagna, University of Cagliari, Italy Arnaldo Cecchini, University of Sassari, Italy Donatella Cialdea, University of Molise, Italy Valerio Cutini, University of Pisa, Italy, Italy Luciano De Bonis, University of Molise, Italy Andrea De Montis, University of Sassari, Italy Filippo de Rossi, University of Sannio (Dean of the University of Sannio), Italy Lidia Diappi, Polytechnic University of Milan, Italy Isidoro Fasolino, University of Salerno, Italy Mariano Gallo, University of Sannio, Italy Lilli Gargiulo, University of Naples Federico II, Italy Roberto Gerundo, University of Salerno, Italy Paolo La Greca, University of Catania, Italy Giuseppe B. Las Casas, University of Basilicata, Italy

Anna Loffredo, Institute of Management, Scuola Superiore Sant'Anna Pisa, Italy

Robert Laurini, University of Lyon, France Antonio Leone, Tuscia University, Italy

Silvana Lombardo, University of Pisa, Italy Giovanni Maciocco, University of Sassari, Italy Giulio Maternini, University of Brescia, Italy



Francesco Domenico Moccia, University of Naples Federico II, Italy Bruno Montella, University of Naples "Federico II" (Director of DICEA), Italy Beniamino Murgante, University of Basilicata, Italy Agostino Nuzzolo, University of Rome, Italy Sylvie Occelli, IRES Turin, Italy Rocco Papa, University of Naples Federico II, Italy Maria Paradiso, University of Sannio, Italy Domenico Patassini, IUAV, Venice, Italy Michele Pezzagno, University of Brescia, Italy Fulvia Pinto, Polytechnic University of Milan, Italy Giovanni Rabino, Polytechnic University of Milan, Italy Giuseppe Roccasalva, Polytechnic University of Turin, Italy Bernardino Romano, University of L'Aquila, Italy Francesco Russo, Mediterranean University Reggio Calabria, Italy Michelangelo Russo, University of Naples Federico II, Italy Ferdinando Semboloni, University of Firenze, Italy Agata Spaziante, Polytechnic University of Turin, Italy Michela Tiboni, University of Brescia, Italy Maurizio Tira, University of Brescia, Italy Simona Tondelli, University of Bologna, Italy Umberto Villano, University of Sannio (Director of DING), Italy Ignazio Vinci. University of Palermo. Italy Corrado Zoppi, University of Cagliari, Italy

LOCAL SCIENTIFIC COMMITTEE

Rosaria Battarra, ISSM, National Research Council, Italy Romano Fistola, DING, University of Sannio, Italy Lilli Gargiulo, DICEA, University of Naples Federico II, Italy Adriana Galderisi, DICEA, University of Naples Federico II, Italy Rosa Anna La Rocca, DICEA, University of Naples Federico II, Italy Giuseppe Mazzeo, ISSM, National Research Council, Italy Enrica Papa, University of Amsterdam, Netherlands

LOCAL ADMINISTRATIVE TEAM

Gennaro Angiello, TeMA Lab, University of Naples Federico II, Italy Gerardo Carpentieri, TeMA Lab, University of Naples Federico II, Italy Stefano Franco, TeMA Lab, University of Naples Federico II, Italy Laura Russo, TeMA Lab, University of Naples Federico II, Italy Floriana Zucaro, TeMA Lab, University of Naples Federico II, Italy



EIGHTH INTERNATIONAL CONFERENCE INPUT 2014

SMART CITY. PLANNING FOR ENERGY, TRANSPORTATION AND SUSTAINABILITY OF THE URBAN SYSTEM

This special issue of TeMA collects the papers presented at the Eighth International Conference INPUT, 2014, titled "Smart City. Planning for energy, transportation and sustainability of the urban system" that takes place in Naples from 4 to 6 of June 2014.

INPUT (Innovation in Urban Planning and Territorial) consists of an informal group/network of academic researchers Italians and foreigners working in several areas related to urban and territorial planning. Starting from the first conference, held in Venice in 1999, INPUT has represented an opportunity to reflect on the use of Information and Communication Technologies (ICTs) as key planning support tools. The theme of the eighth conference focuses on one of the most topical debate of urban studies that combines , in a new perspective, researches concerning the relationship between innovation (technological, methodological, of process etc..) and the management of the changes of the city. The Smart City is also currently the most investigated subject by TeMA that with this number is intended to provide a broad overview of the research activities currently in place in Italy and a number of European countries. Naples, with its tradition of studies in this particular research field, represents the best place to review progress on what is being done and try to identify some structural elements of a planning approach.

Furthermore the conference has represented the ideal space of mind comparison and ideas exchanging about a number of topics like: planning support systems, models to geo-design, qualitative cognitive models and formal ontologies, smart mobility and urban transport, Visualization and spatial perception in urban planning innovative processes for urban regeneration, smart city and smart citizen, the Smart Energy Master project, urban entropy and evaluation in urban planning, etc..

The conference INPUT Naples 2014 were sent 84 papers, through a computerized procedure using the website www.input2014.it . The papers were subjected to a series of monitoring and control operations. The first fundamental phase saw the submission of the papers to reviewers. To enable a blind procedure the papers have been checked in advance, in order to eliminate any reference to the authors. The review was carried out on a form set up by the local scientific committee. The review forms received were sent to the authors who have adapted the papers, in a more or less extensive way, on the base of the received comments. At this point (third stage), the new version of the paper was subjected to control for to standardize the content to the layout required for the publication within TeMA. In parallel, the Local Scientific Committee, along with the Editorial Board of the magazine, has provided to the technical operation on the site TeMA (insertion of data for the indexing and insertion of pdf version of the papers). In the light of the time's shortness and of the high number of contributions the Local Scientific Committee decided to publish the papers by applying some simplifies compared with the normal procedures used by TeMA. Specifically:

- Each paper was equipped with cover, TeMA Editorial Advisory Board, INPUT Scientific Committee, introductory page of INPUT 2014 and summary;
- Summary and sorting of the papers are in alphabetical order, based on the surname of the first author;
- Each paper is indexed with own DOI codex which can be found in the electronic version on TeMA website (www.tema.unina.it). The codex is not present on the pdf version of the papers.



SMART CITY PLANNING FOR ENERGY, TRANSPORTATION AND SUSTAINABILITY OF THE URBAN SYSTEM Special Issue, June 2014

Contents

1.	The Plan in Addressing the Post Shock Conflicts 2009-2014. A First Balance Sheet of the Reconstruction of L'Aquila Fabio Andreassi, Pierluigi Properzi	1-13
2.	Assessment on the Expansion of Basic Sanitation Infrastructure. In the Metropolitan Area of Belo Horizonte - 2000/2010 Grazielle Anjos Carvalho	15-26
3.	Temporary Dwelling of Social Housing in Turin. New Responses to Housing Discomfort Giulia Baù, Luisa Ingaramo	27-37
4.	Smart Communities. Social Innovation at the Service of the Smart Cities Massimiliano Bencardino, Ilaria Greco	39-51
5.	Online Citizen Reporting on Urban Maintenance: A Collection, Evaluation and Decision Support System Ivan Blečić, Dario Canu, Arnaldo Cecchini, Giuseppe Andrea Trunfio	53-63
6.	Walkability Explorer. An Evaluation and Design Support Tool for Walkability Ivan Blečić, Arnaldo Cecchini, Tanja Congiu, Giovanna Fancello, Giuseppe Andrea Trunfio	65-76
7.	Diachronic Analysis of Parking Usage: The Case Study of Brescia Riccardo Bonotti, Silvia Rossetti, Michela Tiboni, Maurizio Tira	77-85
8.	Crowdsourcing. A Citizen Participation Challenge Júnia Borges, Camila Zyngier	87-96
9.	Spatial Perception and Cognition Review. Considering Geotechnologies as Urban Planning Strategy Júnia Borges, Camila Zyngier, Karen Lourenço, Jonatha Santos	97-108

10.	Dilemmas in the Analysis of Technological Change. A Cognitive Approach to Understand Innovation and Change in the Water Sector Dino Borri, Laura Grassini	109-127
11.	Learning and Sharing Technology in Informal Contexts. A Multiagent-Based Ontological Approach Dino Borri, Domenico Camarda, Laura Grassini, Mauro Patano	129-140
12.	Smartness and Italian Cities. A Cluster Analysis Flavio Boscacci, lla Maltese, llaria Mariotti	141-152
13.	Beyond Defining the Smart City. Meeting Top-Down and Bottom-Up Approaches in the Middle Jonas Breuer, Nils Walravens, Pieter Ballon	153-164
14.	Resilience Through Ecological Network Grazia Brunetta, Angioletta Voghera	165-173
15.	ITS System to Manage Parking Supply: Considerations on Application to the "Ring" in the City of Brescia Susanna Bulferetti, Francesca Ferrari, Stefano Riccardi	175-186
16.	Formal Ontologies and Uncertainty. In Geographical Knowledge Matteo Caglioni, Giovanni Fusco	187-198
17.	Geodesign From Theory to Practice: In the Search for Geodesign Principles in Italian Planning Regulations Michele Campagna, Elisabetta Anna Di Cesare	199-210
18.	Geodesign from Theory to Practice: From Metaplanning to 2nd Generation of Planning Support Systems Michele Campagna	211-221
19.	The Energy Networks Landscape. Impacts on Rural Land in the Molise Region Donatella Cialdea, Alessandra Maccarone	223-234
20.	Marginality Phenomena and New Uses on the Agricultural Land. Diachronic and Spatial Analyses of the Molise Coastal Area Donatella Cialdea, Luigi Mastronardi	235-245
21.	Spatial Analysis of Urban Squares. 'Siccome Umbellico al corpo dell'uomo' Valerio Cutini	247-258

22	2. Co-Creative, Re-Generative Smart Cities. Smart Cities and Planning in a Living Lab Perspective 2 Luciano De Bonis, Grazia Concilio, Eugenio Leanza, Jesse Marsh, Ferdinando Trapani	259-270
23	3. The Model of Voronoi's Polygons and Density: Diagnosis of Spatial Distribution of Education Services of EJA in Divinópolis, Minas Gerais, Brazil Diogo De Castro Guadalupe, Ana Clara Mourão Moura	271-283
24	 Rural Architectural Intensification: A Multidisciplinar Planning Tool Roberto De Lotto, Tiziano Cattaneo, Cecilia Morelli Di Popolo, Sara Morettini, Susanna Sturla, Elisabetta Venco 	285-295
25	5. Landscape Planning and Ecological Networks. Part A. A Rural System in Nuoro, Sardinia Andrea De Montis, Maria Antonietta Bardi, Amedeo Ganciu, Antonio Ledda, Simone Caschili, Maurizio Mulas, Leonarda Dessena, Giuseppe Modica, Luigi Laudari, Carmelo Riccardo Fichera	297-307
26	5. Landscape Planning and Ecological Networks. Part B. A Rural System in Nuoro, Sardinia Andrea De Montis, Maria Antonietta Bardi, Amedeo Ganciu, Antonio Ledda, Simone Caschili, Maurizio Mulas, Leonarda Dessena, Giuseppe Modica, Luigi Laudari, Carmelo Riccardo Fichera	309-320
27	7. Sea Guidelines. A Comparative Analysis: First Outcomes Andrea De Montis, Antonio Ledda, Simone Caschili, Amedeo Ganciu, Mario Barra, Gianluca Cocco, Agnese Marcus	321-330
28	3. Energy And Environment in Urban Regeneration. Studies for a Method of Analysis of Urban Periphery Paolo De Pascali, Valentina Alberti, Daniela De Ioris, Michele Reginaldi	331-339
29	P. Achieving Smart Energy Planning Objectives. The Approach of the Transform Project llaria Delponte	341-351
30	 From a Smart City to a Smart Up-Country. The New City-Territory of L'Aquila Donato Di Ludovico, Pierluigi Properzi, Fabio Graziosi 	353-364
31	I. Geovisualization Tool on Urban Quality. Interactive Tool for Urban Planning Enrico Eynard, Marco Santangelo, Matteo Tabasso	365-375

32.	Visual Impact in the Urban Environment. The Case of Out-of-Scale Buildings Enrico Fabrizio, Gabriele Garnero	377-388
33.	Smart Dialogue for Smart Citizens: Assertive Approaches for Strategic Planning Isidoro Fasolino, Maria Veronica Izzo	389-401
34.	Digital Social Networks and Urban Spaces Pablo Vieira Florentino, Maria Célia Furtado Rocha, Gilberto Corso Pereira	403-415
35.	Social Media Geographic Information in Tourism Planning Roberta Floris, Michele Campagna	417-430
36.	Re-Use/Re-Cycle Territories: A Retroactive Conceptualisation for East Naples Enrico Formato, Michelangelo Russo	431-440
37.	Urban Land Uses and Smart Mobility Mauro Francini, Annunziata Palermo, Maria Francesca Viapiana	441-452
38.	The Design of Signalised Intersections at Area Level. Models and Methods Mariano Gallo, Giuseppina De Luca, Luca D'acierno	453-464
39.	Piano dei Servizi. Proposal for Contents and Guidelines Roberto Gerundo, Gabriella Graziuso	465-476
40.	Social Housing in Urban Regeneration. Regeneration Heritage Existing Building: Methods and Strategies Maria Antonia Giannino, Ferdinando Orabona	477-486
41.	Using GIS to Record and Analyse Historical Urban Areas Maria Giannopoulou, Athanasios P. Vavatsikos, Konstantinos Lykostratis, Anastasia Roukouni	487-497
42.	Network Screening for Smarter Road Sites: A Regional Case Attila Grieco, Chiara Montaldo, Sylvie Occelli, Silvia Tarditi	499-509
43.	Li-Fi for a Digital Urban Infrastructure: A Novel Technology for the Smart City Corrado lannucci, Fabrizio Pini	511-522
44.	Open Spaces and Urban Ecosystem Services. Cooling Effect towards Urban Planning in South American Cities Luis Inostroza	523-534

45.	From RLP to SLP: Two Different Approaches to Landscape Planning Federica Isola, Cheti Pira	535-543
46.	Revitalization and its Impact on Public. Space Organization A Case Study of Manchester in UK, Lyon in France and Łódź in Poland Jarosław Kazimierczak	545-556
47.	Geodesign for Urban Ecosystem Services Daniele La Rosa	557-565
48.	An Ontology of Implementation Plans of Historic Centers: A Case Study Concerning Sardinia, Italy Sabrina Lai, Corrado Zoppi	567-579
49.	Open Data for Territorial Specialization Assessment. Territorial Specialization in Attracting Local Development Funds: an Assessment. Procedure Based on Open Data and Open Tools Giuseppe Las Casas, Silvana Lombardo, Beniamino Murgante, Piergiuseppe Pontrandolfi, Francesco Scorza	581-595
50.	Sustainability And Planning. Thinking and Acting According to Thermodinamics Laws Antonio Leone, Federica Gobattoni, Raffaele Pelorosso	597-606
51.	Strategic Planning of Municipal Historic Centers. A Case Study Concerning Sardinia, Italy Federica Leone, Corrado Zoppi	607-619
52.	A GIS Approach to Supporting Nightlife Impact Management: The Case of Milan Giorgio Limonta	621-632
53.	Dealing with Resilience Conceptualisation. Formal Ontologies as a Tool for Implementation of Intelligent Geographic Information Systems Giampiero Lombardini	633-644
54.	Social Media Geographic Information: Recent Findings and Opportunities for Smart Spatial Planning Pierangelo Massa, Michele Campagna	645-658
55.	Zero Emission Mobility Systems in Cities. Inductive Recharge System Planning in Urban Areas Giulio Maternini, Stefano Riccardi, Margherita Cadei	659-669

56. Urban Labelling: Resilience and Vulnerability as Key Concepts for a Sustainable Planning Giuseppe Mazzeo	671-682
57. Defining Smart City. A Conceptual Framework Based on Keyword Analysis Farnaz Mosannenzadeh, Daniele Vettorato	683-694
58. Parametric Modeling of Urban Landscape: Decoding the Brasilia of Lucio Costa from Modernism to Present Days Ana Clara Moura, Suellen Ribeiro, Isadora Correa, Bruno Braga	695-708
59. Smart Mediterranean Logics. Old-New Dimensions and Transformations of Territories and Cites-Ports in Mediterranean Emanuela Nan	709-718
60. Mapping Smart Regions. An Exploratory Approach Sylvie Occelli, Alessandro Sciullo	719-728
61. Planning Un-Sustainable Development of Mezzogiorno. Methods and Strategies for Planning Human Sustainable Development Ferdinando Orabona, Maria Antonia Giannino	t 729-736
62. The Factors Influencing Transport Energy Consumption in Urban Areas: a Review Rocco Papa, Carmela Gargiulo, Gennaro Angiello	737-747
63. Integrated Urban System and Energy Consumption Model: Residential Buildings Rocco Papa, Carmela Gargiulo, Gerardo Carpentieri	749-758
64. Integrated Urban System and Energy Consumption Model: Public and Singular Buildings Rocco Papa, Carmela Gargiulo, Mario Cristiano	759-770
65. Urban Smartness Vs Urban Competitiveness: A Comparison of Italian Cities Rankings Rocco Papa, Carmela Gargiulo, Stefano Franco, Laura Russo	771-782
66. Urban Systems and Energy Consumptions: A Critical Approach Rocco Papa, Carmela Gargiulo, Floriana Zucaro	783-792
67. Climate Change and Energy Sustainability. Which Innovations in European Strategies and Plans Rocco Papa, Carmela Gargiulo, Floriana Zucaro	793-804

An Assessmer	onnectivity And Ecosystem Services. nt by Pandora 3.0 Model for Land Use Decision Making sso, Federica Gobattoni, Francesco Geri, o, Antonio Leone	805-816
a Common Ba	he City. GHG Emissions Inventory: aseline for the Design of Urban and Industrial Ecologies no, Marco Rosini	817-828
70. Urban Plannin Fulvia Pinto	ng and Climate Change: Adaptation and Mitigation Strategies	829-840
A Social Learn	g Simulation for Enhancing Disaster Resilience. ning Tool for Modern Disaster Risk Management aka Na Sakonnakron, Pongpisit Huyakorn, Paola Rizzi	841-851
	as a Model. Overview on Communication Techniques and Urban Planning o, Elena Masala	853-862
73. Ontologies and Giovanni Rabino	nd Methods of Qualitative Research in Urban Planning	863-869
Regeneration Comparing Th	ching for a New Connection. Proposal for Naples Waterfront Like an Harbourscape: nree Case Studies usso, Enrico Formato	871-882
75. Sensitivity Ass in the Province Luisa Santini, Se		883-895
•	rt Urban Landscapes. Platform for Placemaking	897-907
	Plant. Environmental Technology Management Tools nent Processes	909-920
•	ervices and Border Regions. om Czech – Polish Borderland	921-932
	Side of the Reflective Planner. Updating the Schön's Findings tufano Melone, Giovanni Rabino	933-940

80.	Achieving People Friendly Accessibility. Key Concepts and a Case Study Overview Michela Tiboni, Silvia Rossetti	941-951
81.	Planning Pharmacies: An Operational Method to Find the Best Location Simona Tondelli, Stefano Fatone	953-963
82.	Transportation Infrastructure Impacts Evaluation: The Case of Egnatia Motorway in Greece Athanasios P. Vavatsikos, Maria Giannopoulou	965-975
83.	Designing Mobility in a City in Transition. Challenges from the Case of Palermo Ignazio Vinci, Salvatore Di Dio	977-988
84.	Considerations on the Use of Visual Tools in Planning Processes: A Brazilian Experience Camila Zyngier, Stefano Pensa, Elena Masala	989-998




TeMA INPUT 2014 Print ISSN 1970-9889, e- ISSN 1970-9870

DOI available on the on-line version

Licensed under the Creative Commons Attribution Non Commercial License 3.0 www.tema.unina.it SPECIAL ISSUE

Eighth International Conference INPUT Smart City - Planning for Energy, Transportation and Sustainability of the Urban System

Naples, 4-6 June 2014



SPATIAL PERCEPTION AND COGNITION REVIEW

CONSIDERING GEOTECHNOLOGIES AS URBAN
PLANNING STRATEGY

JÚNIA BORGES a, CAMILA ZYNGIER b, KAREN LOURENÇO c, JONATHA SANTOS d

^a Laboratório de Geoprocessamento – Escola de Arquitetura – UFMG – Belo Horizonte, BR e-mail: juniaborges@yahoo.com.br URL http://geoproea.arq.ufmg.br/

b, c, d Laboratório de Geoprocessamento – Escola de Arquitetura – UFMG – Belo Horizonte, BR e-mail: camila.zyngier@gmail.com URL http://qeoproea.arq.ufmq.br/

ABSTRACT

This article proposes a review of the spatial cognition and perception principles, referring to the definition proposed by Cullen and Lynch, through the geotechnology tools. It presents a case study to be analyzed through Geographical Information Systems (GIS), 3D Modeling, Spatial Analysis and Data Base Structure. This proposition presents reflections about the concepts and values of the early foundations of the spatial perception and cognition theories as a base to promote participative planning, investigating how geotechnologies can favor the registration and identification of landscape values to be considered in urban planning. The downtown of Belo Horizonte (Brazil) was defined as a case study to promote the exercise of these reflections, aiming to present a practical illustration of the methodological proposition. This work tried to reach its purpose inquiring how geotechnologies could enhance knowledge gain in the Urban Planning practice. It points out some research paths that could be followed, as well as new approaches to the development of academic understanding of the geotechnologies role in the urban planning scenario.

KEYWORDS

Perception, Cognition, Spatial Analysis, Geographic Information Systems.

1 COGNITIVE ASPECTS OF SPACE, AN OPPORTUNITY TO GIS

This work started with the idea that: representations of the world, beyond the sensory field, are, in addition to a physical view of the space, being formed with and through the mental faculties of the human being. As indicated by Faria [4] "the view is very far from being confined to the sense externalized through the eyes: it is constructed in the mind."

Thus, this research seeks to consider relations between subject and object and is based upon foundations of perception and cognition spatial theories, with priority to visit works that deal with this subject. From then, this inquiry tries to point out how the physical object and relational spaces could enable a transformation of sedimented perceptions towards the construction of strategies for Urban Planning.

As theoretical bases, classical authors were discussed, such as Kevin Lynch [12], with The image of the city, and Gordon Cullen [3], with Urban Landscape. On one hand Lynch's readings gave support to perceive "place" concepts through structuring elements, mental map creation, legibility conditions, landscape identity and singularity. On the other hand, Cullen's references helped in the identification of place's cognition, considering one's insertion in a landscape and the proximity of all points of view that it encompasses. Both approaches enabled the identification of genius loci, which can be defined, according to Norbert Schultz, as the character of a landscape, what is valued by the community, and must be considered by urban projects [19].

To carry out this exercise, the methodology proposed investigates the potential of geotechnologies and tested it on a case study at the city of Belo Horizonte (Brazil). The choice of the case study refers to the facility to visit the place and to identify axes and notable figures from the point of view of the user's location and culture. It is understood that this relationship promotes the understanding of the processes investigated by reinforcing the importance of space to the human being, and particularly of the changes that are proposed and designed for the environmental and urban space.

URBAN PERCEPTION AND COGNITION: THE PROCESS OF FORMING 2 REPRESENTATIONS

Currently, the practice of spatial perception in daily life is superposed by the fast pace of big cities. The need for comfort and displacement ultimately dictate the relationships between subjects and things, and between the subjects themselves. For Lynch [12], "the moving parts of a city, especially the people and activities, are as important as their physical properties and parts."

In this sense, the development of technologies can facilitate the "automatic" understanding of objects and their surroundings. Consequently, seeing the world, beyond the act of "seeing" becomes a distant action of individual and collective naturalness, which is rationalized and becomes part of cold and distant feelings, emotions and affections reality that usually, connect to sensory experiences. Thus, "in most cases, our perception is not full, but very partial and fragmented while involved in other references [12]".

Besides the spatial perception, understood as the instinctive ability of human beings to create a mind map, with references to location and shift in the territory, resulting in the primary identification with the space in which it operates, is also relevant in this research the concept of spatial cognition.

The concept of spatial cognition relates to use conditions of memory and sensitivity, and enhances the sense of space to be hierarchical among the sense of place, equipped with related spatial experience values. Cognition occurs when there is apprehension of how the world works, with its forms and principles. Cognition is not a static or passive concept, since it is not determined, but conditioned and contextualized. Through cognition, the subject can transform surroundings according to the cultural baggage that moves him.

Among the authors of spatial perception stands out Lynch [12, 13, 14], and also, in Brazil the group of Brasilia University conducts studies on the topic [11]. In this framework other authors should be cited such as Tuan [27, 28], which discusses the relationship of topophilia (feeling for the place) and space and place; Schulz [24], who introduced the concept of genius loci (essence of the place) and Cullen [3].

The moment of perception and cognition of space is a time of social consciousness. It is the funding, selection and organization of environmental information process-oriented decision making. Largely automatic and even unconsciously, a person uses internalized spatial, architectural, urban and landscape understandings to compose a mental frame of the organization of their surroundings and coherence in the dynamics of its functioning.

The revisiting process of perception and cognition theories involves passing from the importance of space to the importance of man-space. This review may contribute to increase understanding about the contemporary city once such process is directly connected to the quest of understanding the subject who experiences space socially produced through experience, memory, intellect, imagination and emotions. This subject "re means" the concerned space and gives sense to the plastic shapes and their relationships.

The figure of the Architect and Urbanist arises in this interim as a decoder process agent including shapes and data. Thus, the "decoder-architect" can enrich the environmental perception, by entering the other beings world to decode it. Therefore, the Architect may come to infer about perceptual reality of the collective social and also about the creation of other sensations from new urban design.

For Cullen [3], the role of the architect, designing (related to the decoder role here), was disturbed by the speed with which they operate changes. To the author, "the rate at which the changes are processed today prevents urban planners to apprehend and settle empirically to humanize the raw material that comes across them. The environment is poorly digested". [3]. It is interesting to note that the reasons that caused this statement made by Cullen, more than forty years ago, still remain related to such imbalance: "there is more people, more houses and more equipment; increasingly rapid communications, construction methods still poorly mastered", can still be appointed by architects and city planners as a problem for the appropriate perception that leads to well-executed project [3].

In response and indication on how to do planning in such conditions, Cullen emphasizes the need to "popularize as most as possible the Art of the Environment." For the author, "the way the environment is constructed is potentially one of the most widespread and exciting sources of pleasure" [3].

Cullen's approach reinforces the need to analyze and study the process of uptake, assimilation and understanding of space by individuals who experience and make their place. In this sense, the architect must take its partial role, intention, and seek a way to translate and decode the desire of the collectivity. The partial role pointed here refers to the cognitive process in the human sciences which will never be fully apprehended and understood, they will always be more accepted solutions and they will always be partial.

CONTEXT

"Currently, has grown by town halls the interest and investments in Urban Planning, one time that the organization and life quality in municipalities depends directly of this. Consequently, the demands for tools that enable the creation and analysis of constraints data of this planning have been each time more frequent." [5].

Belo Horizonte is the third largest metropolis of Brazil and, despite its present great advances in public policy and environmental planning, and possess a Master Plan [20] well structured, needs, as how the rest of the country, of strategies and tools for their development considering the landscape as resource planning. In this sense, is scarce the material about municipal normative that addresses the process of land parceling, use and occupation from a landscape perspective. Also, when addressed, is under a very broad conceptual look towards *general aspects that characterize certain areas*, as in the case of a Belo Horizonte Master Plan, which binds to the term *urban landscape*.

Regarding the development of the database, use of geotechnologies and adopting of spatial perception and cognition resources, the municipality, is a national reference of preparation and organization cartographic georeferenced bases. At the same time, "the town halls in general have a poor cartographic base of your municipality. Most of them appear just as papers collections with drawings of lots, often without special precision, reference points, projections nor appropriate scale systems. The drawings are represented in the form of sketches, without geometric rigor and non-georeferenced, hindering the creation of a digital database or providing large distortions in the same." [5].

The use of landscape as a tool for planning might allow problematizing, conceptualizing and especially developing the diversity of issues that involve complex urban environment. The cultural issues may be reviewed, and placed in a similar relevance level to natural issues. In this sense, the Urban Planning processes, which have been applied in Belo Horizonte and other cities, may expand its scope of influence or activity. At the same time, may cover the changing character of environmental realities, approaching its complexity.

Moreover, the adoption of features that search for the landscape resignification and revalorization, considering individual and collective perspectives, move in the same direction that recent research of this field, as pointed by Moura [18]: "recent scenario was one of recognizing Geographic Information Systems' potentials, as well as considering communication and information exchange processes, and initial legislation regarding propagation of information. In a process continuously more integrated and global, geo-technology tools started to respond to the following values: wide communication with different users; wide interoperability; and wide promotion of systemic approach, by modeling processes and building interpretative portraits and simulators for reality." In this sense, Belo Horizonte can contribute, one more time, to the development of tools and instruments for a better understanding of urban, Brazilian and of other realities. In Brazil, the current scenario of discussions about landscape shows a singular situation. According to Freire et al. [6], "given the intense process of urbanization wide-spread in the territory with forces acting similarly in a greater or lesser ex- tent, not only in large urban centers but as in medium and small size cities. The use of models and geotechnologies grows in importance in its way as supporting tools for planning, insofar as this interferes on planning and de-fining the landscape that must be understood as a right from all the populations of the cities. In Brazil, changes in legislation process increased popular participation. Thus, the development of studies and investigation of the processes of intraurban change, we must emphasize the

4 INFORMATION MODELING FOR URBAN PLANNING

utility of geotechnologies and their analysis techniques"

Under Freire et al. [6] the main features of the projected visible urban landscape can be synthetically quoted as follows:

 The urban landscape is endowed with projected visible dynamism, and is a product of human action that produces a superimposed palimpsest [2, 10, 22, 25];

- It is endowed with a historical dimension combined with a spatial dimension [23];
- The architecture and urbanism aspects are inseparable in the urban landscape, since it is the result of the interplay of these aspects [7];
- Its interpretation depends on the observer's point of view, since it is the result of cognitive processes
 [15), and also who presents to the public, as this presentation may be imbued with some kind of strategy, for example, related to entrepreneurship [10, 26].

If we can embrace the variety of information that provides the environment when we represent it, we can achieve the diversity of possible perspectives, starting from the object towards the look. The 3D representations carry the potential to cover the environmental spatial and temporal changes, favoring an acceleration of understanding of the spatial processes and phenomena. At the same time, allows the combination of different perspectives, even simultaneously, by handling your tools and building models of representation.

Santana [21], referring to Campagna says: "The conditions that now presents allow the urban planner to simulate, in expanded reality, the resulting on landscapes of their propositions of zoning, occupation models and tables of urban parameters. This employed more largely as tool by the urban planner will allow the bridge among technical, administrative and community languages. Everybody will be able to give opinions and to make decisions, democratically, favored by the best ways of com Giacomelli [8] states that the complexity of those models and the variety and volume of information need to be studied in terms of environment of processing and post-processing, related not only to GIS technology."

5 METHODOLOGY

The first step to execute this work was to identify the most important authors that dealt with space understanding of. We identified Cullen and Lynch as the most relevant to the analysis and others to support some issues. Both have pertinent work towards spatial cognition and perception despite the long distance that they were conceived.

It is well understood and proved that geotechnologies enhance and improve understanding of spatial relationships, so it instigated the research group to revisit Cullen and Lynch concepts using these tools.

As theoretical framework the review and considerations about the concept of urban landscape stated by Gordon Cullen establishes from the process of forming representations that the city is a locus of urban social changes, shall serve as a palimpsest and laboratory for possible interventions in the intention of producing a less segregated and more just space. This concept summarizes and clarifies the difference between a *landscape* and *tangled objects*, and serves as an instrument for establishing relations between objects seen/perceived and the subject. For Adam [1], Cullen's definition to the urban landscape "is the art of making coherent and organized, visually, the tangle of buildings, streets and spaces that make up the urban environment."

To Gordon Cullen [3], the urban landscape is made up of space in which "society shares experiences of pleasure and conflict, encounter and clash, inclusion and exclusion, in a historical dimension that reflects the experiences of its inhabitants". The author highlights the dynamic and propitiator character of various interactions of the urban landscape, defining it as a locus in constant transformation. [3].

To understand this concept and the examples designed by Cullen, some sites where examples could be perceived were mapped in the city of Belo Horizonte. To address the research, a layer of information with the data was created through a table containing: concept, photography of site, and other comments. Then

the occurrences were indexed to corresponding locations of each photograph (Figure 1) using georeferenced points.

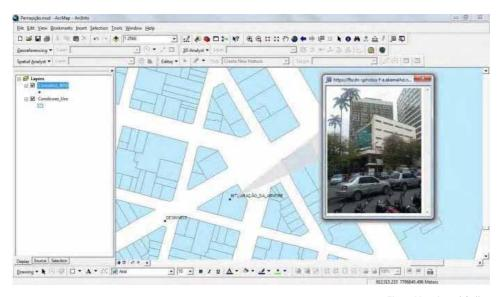


Fig. 1 Mapping of Cullen's Concepts

After this step, the issue of the space perception through "serial vision" [3] was deepened. According to the author "the path from one end to another in a plan, for example, shows a sequence of views. The uniform progression of a walker is punctuated by series of sudden contrasts that have great visual impact and give life to the path". [3].

Such indexing, was part of a search for exemplifying Cullen "themes" through new technologies for spatial analysis and relate them to the current reality and to a different spatial area than those shown in Urban Landscape [3].

The potential of geotechnologies favor the revisits to the principles of spatial cognition and perception, to create conditions for practical use in processes of interpretation on environmental and urban planning. Among the resources made available by geotechnologies, more specifically by the Geographic Information Systems (GIS), those which were included in this research can be highlighted:

- Georeferencing information and the possibility of overlapping and combining information from layers;
- Association of cartographic and alphanumeric database and the possibility of feeding it with information detailing the occurrence data;
- Organization of a database;
- Three-dimensional modeling;
- Implementation of combination of variables models;
- Implementation of point of view models.

6 DEVELOPMENT – CASE STUDY APPLICATION IN THE CENTRAL REGION OF BELO HORIZONTE

Some countries, such as Britain already adopt sight fields as a parameter for approval of building impacts. The London View Management Framework, for instance, provides protection for some targeted views from defined points of the city considered important as they help define the city's identity (Figure 2). The applications of this type of analysis are related to the possibility of identifying notable landscapes and, above all, identify the values to be preserved concerning transformations of the urban landscape.

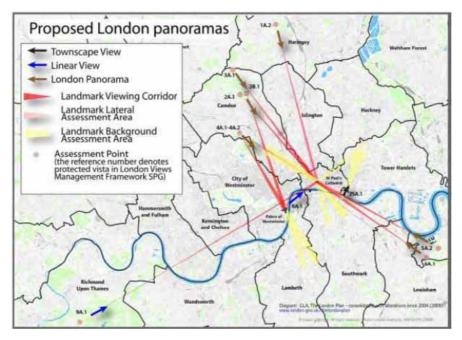


Fig. 2 Map of protected views

Nowadays the municipal law of Belo Horizonte addresses the issue of sight fields only when they are related to the Serra do Curral. Although this mountain range is of great importance and scenic beauty, it is noted that Belo Horizonte, like other cities, when one considers the principles of perception and spatial cognition, has few cultural and historical values sight fields of interest officially contemplated and protected by regulations. So as experimental case study, aiming to expand the panorama of protected sight fields a stretch was chosen in downtown region to demonstrate its importance to their viewing angles. The chosen stretch includes Amazonas Avenue, starts at the Raul Soares Square and goes until Sete de Setembro Square. It also is part of the original urban plan of the Belo Horizonte, designed by the engineer Aarão Reis in the end of the 19th century (Figure 3).



Fig. 3 $\,$ Case of study area and the viewpoints analyzed

After choosing the stretch, a situation of a person walking on the sidewalk, on the right side of the Avenue Amazonas towards Sete de Setembro Square, was proposed. From then, the research group tried to analyze the landscape by applying the concept of *serial vision* [3] and studying the sight field at each point (Figure 4).



Fig. 4 Application of Serial Vision in the first part of the study area

To study the sight fields, *GeoWeb 3D software* was a valuable tool, because it raised a layer from the ground containing the projection of buildings on lots and their respective heights; allowing the analysis of visible and invisible points, since the point of the observer (Figure 5).



Fig. 5 Field of view analysis related to the first photo sequence (Software: GeoWeb 3D)

Note that the same landscape may prove functionally distinct if placed second different viewpoints, as shown in the second sequence of photos and fields of view (Figures 6 and 7).



Fig. 6 Application of Serial Vision in the second part of the study area $\,$

The sequence of figures shown (Figures 4, 5, 6 and 7) confirms one of the functions of the height differences described by Cullen, in this case clearly separates the studied stretch into two parts (Figure 4, 5, 6 and 7 - sequence of photos 1-3 and 4-7).

In the second sequence of pictures (Figure 6 photos 4-7) we see how it defines a focal point [3] on the landscape. It is a symbol of vertical convergence. In our case, the obelisk of Sete de Setembro Square

emerges as a confirmation. Although the heavy traffic has lost the clear function of room, the "lollipop" (as it is called by citizens) marks the main road crossing of Belo Horizonte.

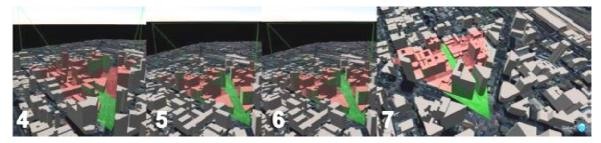


Fig. 7 Field of View Analysis related to the first photo sequence (Software: GeoWeb 3D)

Throughout the selected stretch (Figure 3), the distinction of typologies, shapes and sizes of buildings and landscape elements inserted excitement and drama to the route away from the monotony of a continuous landscape, bringing in all the attractiveness of the unexpected, where the landscape is not only appreciated by individuals, but is in constant interaction with the environment, merging it.

7 CONCLUDING REMARKS

It is recognized through this work that the urban landscape is not considered only by a combination of fixed elements such as buildings and threes but also from the movement of the people among the objects and its interdependent relations. In this sense, the social behaviour shows extreme importance to the study.

Cullen's work show that as the disposition of space can interfere in the emotional aspects of individuals, its applications in Urban Planning should be adopted in a way to accomplish more attractive and comfortable spaces to user even though considering different ideas, tastes and wills.

The value of the use of geotechnologies is highlighted more specifically in the GIS use and the review of the spatial cognition field of research. Among GIS tools that were implemented stands out the construction of a data base, three-dimensional modeling; implementation of combination of variables models and implementation of point of view models. This tools matching contributed to associate the concepts and the methodology of urban landscape interpretation with a more integrated analysis as stated in the beginning of this research. It was possible to produce a combination of different information with significant power of visualization. This path can be of great value to future development seeking the participative planning support as it is a way to act as principle of "see the unseen" [17].

This research started a path that can promote a way to understand and consider the values of a community to the landscape impacts in the urban planning scenario. In the case study area there are no rules, legislation or parameters that take community opinion or cognition relation in to the decision making process. The paper sought an efficient path that governments, stakeholders and urban planners might start taking into consideration once used accessible instruments.

At the time the spatial perception and cognition theories were initially proposed, the set of tools for representation, visualization and spatial analysis were limited, which has given rise to many improvisations that ended up disqualifying the value of such studies of the relationship between user and territory. Yet, when facing new and meaningful opportunities arising from geotechnologies and the diffusion of information, it is possible to review concepts and extend investigations, considering that there are already tools which used in appropriate methodological processes, might favor analyses with repeatable and defensible criteria.

The instruments shown here are also tools that can help academic development, once they represent a way to promote exercises, be a new subject into the graduation courses curricula, where the understanding the landscape progress is fundamental.

REFERENCES

- [1] Adam, R. S. (2008), "Analisando o conceito de paisagem urbana de Gordon Cullen", Da Vinci, 5(1), 61-68.
- [2] Calvino, I. (1990), As Cidades Invisíveis. Companhia da Letras, São Paulo.
- [3] Cullen, G. (1983), Paisagem Urbana. Martins Fontes, São Paulo. (Original title Urban Landscape).
- [4] Faria, S. (2003), Como eu vejo e como os outros acham que eu não vejo. USP, Rede SACI, http://goo.gl/U8aG5p.
- [5] Ferreira, F.C. i (2011), *Geoprocessamento no Planejamento Urbano*. UFMG, Belo Horizonte. http://geoproea.arq.ufmg.br/publicacoes/2011/geoprocessamento-no-planejamento-urbano.
- [6] Freire, G.J.M. *et. al.* (2013), *The use of spatial modeling techniques in Landscape Studies*. UFMG, Belo Horizonte. http://geoproea.arq.ufmg.br/publicacoes/2013/the-use-of-spatial-modeling-techniques-in-landscape-studies.
- [7] Freitas, J.M.F. (2007), *Paisagem urbana: uma abordagem geográfica contemporânea*, Ph.D. thesis, Universidade Federal de Minas Gerais, (mimeo).
- [8] Giacomelli, A. (2006), "Integration of GIS and Simulation Models", in Campagna, M. (ed.), GIS for sustainable development, CRC Press, Boca Raton, 181-192.
- [9] Greater London Authority (2012), *Protecting London's strategic views*, London, Mayor of London, http://www.london.gov.uk/priorities/planning/supplementary-planning-guidance.
- [10] Harvey, D. (1996), "Do gerenciamento ao empresariamento: a transformação da administração urbana no capitalismo tardio", *Espaço & Debates*, XVI, 48-64, http://goo.gl/CKJ4Fa.
- [11] Kohlsdorf, M.E. (1996), A apreensão da forma da cidade, Editora Universidade de Brasília, Brasília.
- [12] Lynch, K. (1960), The Image of the City, MIT Press, Cambridge.
- [13] Lynch, K (1972), What Time is this Place?, MIT Press, Cambridge.
- [14] Lynch, K. (1981), Good City Form, MIT Press, Cambridge, London.
- [15] Lynch, K. (1988), A imagem da cidade, Edições 70, Lisboa.
- [16] Greater London Authority (2012), *The London Plan: Spatial Development Strategy for Greater London*. London, Mayor of London, http://www.london.gov.uk/priorities/planning/london-plan.
- [17] McCormick B.H. *et. al.* (1987), *Visualization in Scientific Computing*. Computer Graphics, New York. http://www.evl.uic.edu/core.php?mod=4&type=3&indi=348%20.
- [18] Moura, A. C. M. (2013) Landscape design or parameterization? Recent tendencies in geo-technologies for representing and planning urban territory. UFMG, Belo Horizonte. http://goo.gl/LWQY8u
- [19] Moura, A.C.M. (2013), Learning topics in urban planning at UFMG: geoprocessing to support analysis, planning and proposal of the urban landscape at neighborhood scale. UFMG, Belo Horizonte. http://goo.gl/XK1Mzf.
- [20] Prefeitura de Belo Horizonte (1996), *Belo Horizonte Master Plan: Law 7165.* Prefeitura de Belo Horizonte, Belo Horizonte. http://www.cmbh.mg.gov.br/leis/legislacao/leis-de-referencia.
- [21] Santana, S. (2013), *Modeling urban landscape: New paradigms and challenges in territorial representation.* UFMG, Belo Horizonte. http://geoproea.arq.ufmg.br/publicacoes/2013/modeling-urban-landscape-new-paradigms-and-challenges-in-territorial-representation.

- [22] Santos, M. (2006), *A natureza do espaço: técnica e tempo, razão e emoção,* Editora da Universidade de São Paulo, São Paulo.
- [23] Sauer, C. (1998), "A morfologia da Paisagem", in Rosendahl Z, Corrêa RL (eds.), *Paisagem, tempo e cultura,* EdUERJ, Rio de Janeiro, 12-74.
- [24] Schulz, C.N. (1980), Genius loci: Towards a phenomenology of architecture, Academy Editions, London.
- [25] Soja, E.W. (2000), Postmetropolis: critical studies of cities and regions, Blackwell Publishing, Los Angeles.
- [26] Souza, M.L. (2006), *Mudar a cidade: uma introdução crítica ao planejamento e a gestão urbanos,* Bertrand Brasil, Rio de Janeiro.
- [27] Tuan, Y.F. (1977), Space and Place: The Perspective of Experience, University of Minnesota Press, Minneapolis.
- [28] Tuan, Y.F. (1974) Topophilia: A Study of Environmental Perception, Attitudes, and Values, Prentice Hall, New Jersey.

IMAGES SOURCES

Fig. 1, 4, 5, 6, 7: Author's files.

Fig. 2: Mayor of London. The London Plan: Spatial Development Strategy for Greater London. http://www.london.gov.uk/thelondonplan/docs/londonplan08.pdf. Feb. 2008.

Fig. 3: Google Maps (accessed in January 2014).

AUTHORS' PROFILE

Júnia Borges

PhD student in Architecture and Urbanism at Federal University of Minas Gerais, UFMG, Master in Analysis and Modeling Environmental Systems (UFMG, 2011), GIS specialist (UFMG, 2007), Tourism and Sustainable Development specialist (UFMG, 2005), Bachelor in Tourism (Newton Paiva University Center, 2003). Has experience in Environmental, GIS and Tourism with emphasis on planning, acting on the following topics: environmental and socioeconomic studies, environmental modeling and mapping, collaborative mapping (VGI - Volunteer Geographic Information), sustainable development, tourism planning, tourism carrying capacity and public use at conservation areas.

Camila Zyngier

Graduated in Architecture and Urbanism, Master Degree in Architecture and Urbanism, and is a Ph.D. student at the School of Architecture of the Federal University of Minas Gerais (UFMG). Has experience in GIS applications for Urban Analysis and Urban Planning. Currently is teaching at Methodist Institute Izabela Hendrix, school of Architecture and Urban Planning. She is a member of the Project "Parametric Modeling of Territorial Occupation: proposal of new resources of geo-technologies to represent and plan the urban territory", with the support of CNPq — National Council for the Scientific and Technological Development - Call MCTI/CNPq/MEC/CAPES No 43/2013, Process: 405664/2013-3. Since 2010 the author works in her Architectural Office.

Karen Katleen Lourenço

Graduate student in Architecture and Urbanism at Federal University of Minas Gerais (UFMG/Brazil) since 2012. Participated in the project "Cadastro Territorial Multifinalitário para a Mesorregião Central Mineira e Metropolitana de Belo Horizonte/PROEXT-MC 2013" (Land Register Multifinalitário to the Mesoregion Central Mining and Belo Horizonte Metropolitan), as an instructor in training course in Geoprocessing and developed research activities and publication of works in national events. Currently Scholarship Owner of "Programa de Inovação e Qualidade no Ensino de Graduação" (Program of innovation and Quality in Graduate Education), working in the projects "Modelagem Paramétrica da Ocupação Territorial" (Parametric Modeling of Territorial Occupation) and "Análise Espacial" (Spatial Analysis) of the Geoprocessing Laboratory of Architecture School, in activities of monitoring and research in the areas of Education and Urban Planning.

Jonatha Lucky Alves Santos

Graduate student in Architecture and Urbanism at Federal University of Minas Gerais (UFMG/Brazil) since 2012. Participated in the project "Cadastro Territorial Multifinalitário para a Mesorregião Central Mineira e Metropolitana de Belo Horizonte/PROEXT-MC 2013" (Land Register Multifinalitário to the Mesoregion Central Mining and Belo Horizonte Metropolitan), as an instructor in training course in Geoprocessing and developed research activities and publication of works in national events.

ACKNOWLEGEMENTS

This work is a contribution to the Project "Parametric Modeling of Territorial Occupation: proposal of new resources of geo-technologies to represent and plan the urban territory", with the support of CNPq – National Council for the Scientific and Technological Development - Call MCTI/CNPq/MEC/CAPES Nº 43/2013, Process: 405664/2013-3. This project was partially financially supported by the CAPES-REUNI and CNPq-Brazil.